

LOSS OF ON-STREET PARKING BETWEEN CONCORD RD & GIPPS ST.

APPROX. 12 SPACES

BICYCLE LOGOS

CONCRETE SEPARATOR ISLAND

Patterson Street

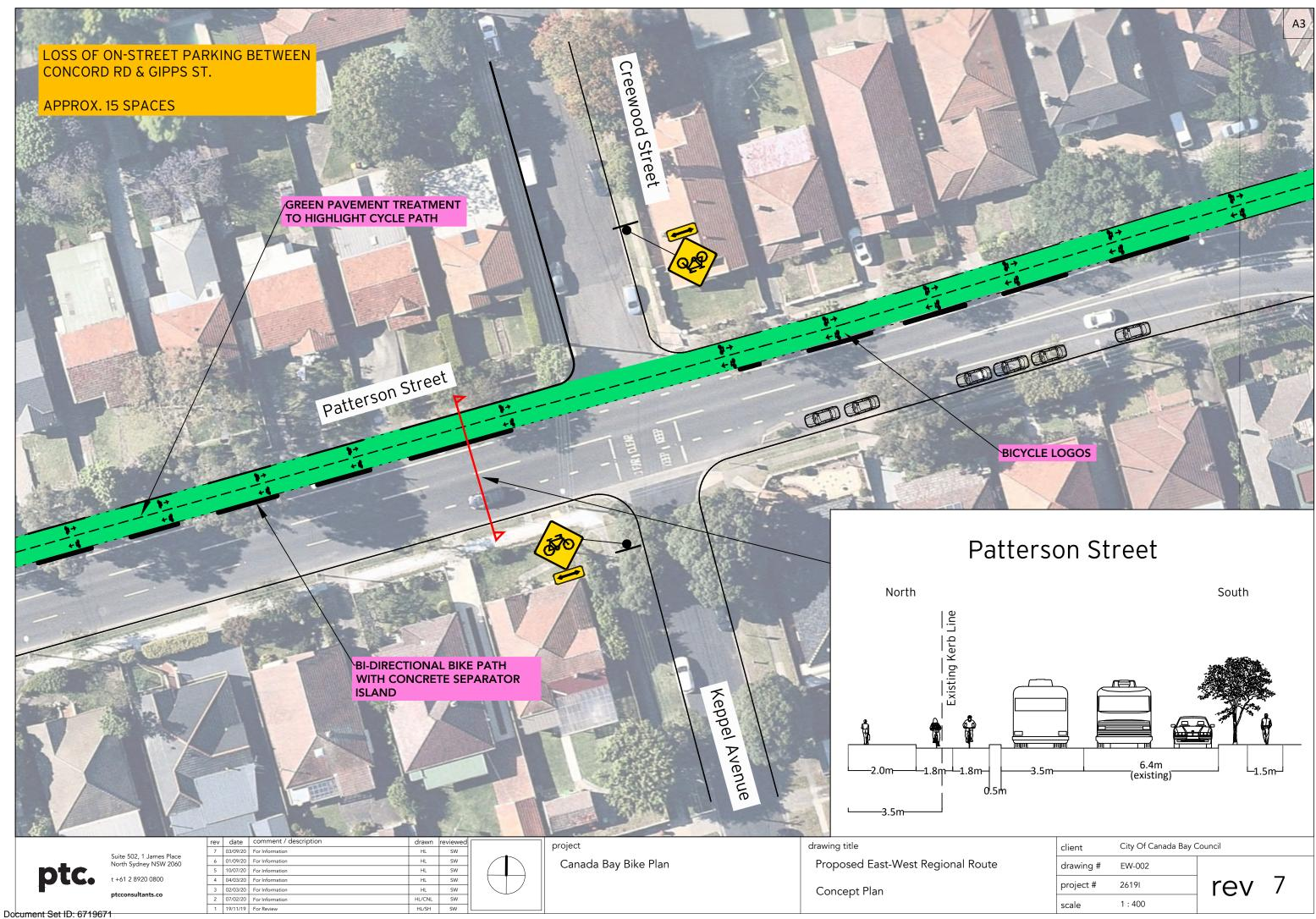
EXISTING ROADWAY WIDTH APPROX. 12.8M KERB-TO-KERB. PROPOSED TO ADJUST NORTHERN KERBLINE TO ACCOMMODATE BI-DIRECTIONAL CYCLE PATH

client drawing # project # scale City Of Canada Bay Council

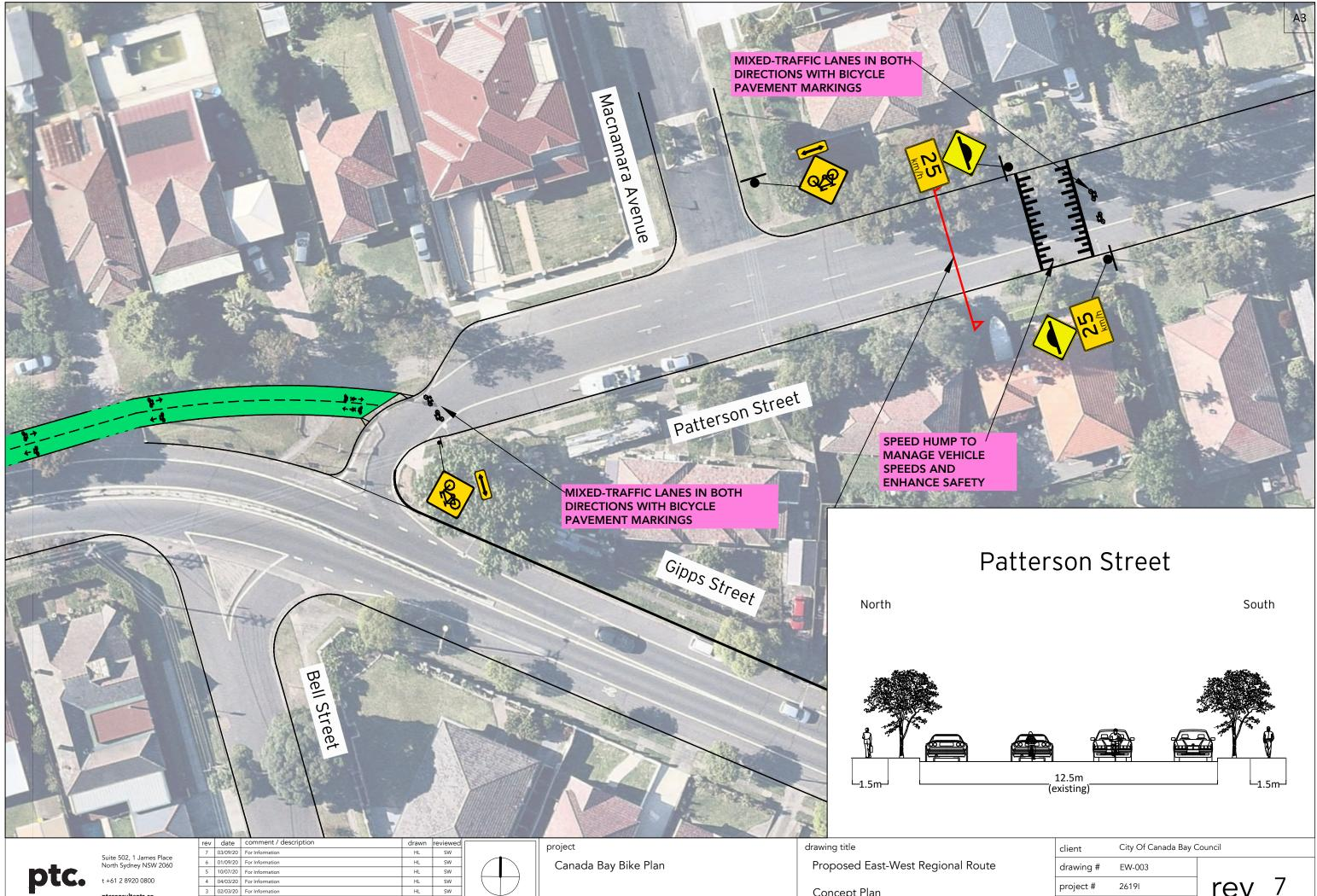
2619I 1 : 400

EW-001

rev 7



City Of Canada Bay Council		
EW-002		
26191	rev	7
1:400		
	EW-002 26191	EW-002 26191



Concept Plan

Document Set ID: 6719671	-
Version: 1, Version Date: 07/09/202	20

3 02/03/20 For Information

2 07/02/20 For Information

1 19/11/19 For Review

HL/CNL SW

HL/SH SW

client	City Of Canada Bay Council		
drawing #	EW-003		
project #	26191	rev	7
scale	1 : 400		



Concept Plan

Document Set ID: 6719671 Version: 1, Version Date: 07/09/2020

3 02/03/20 For Information

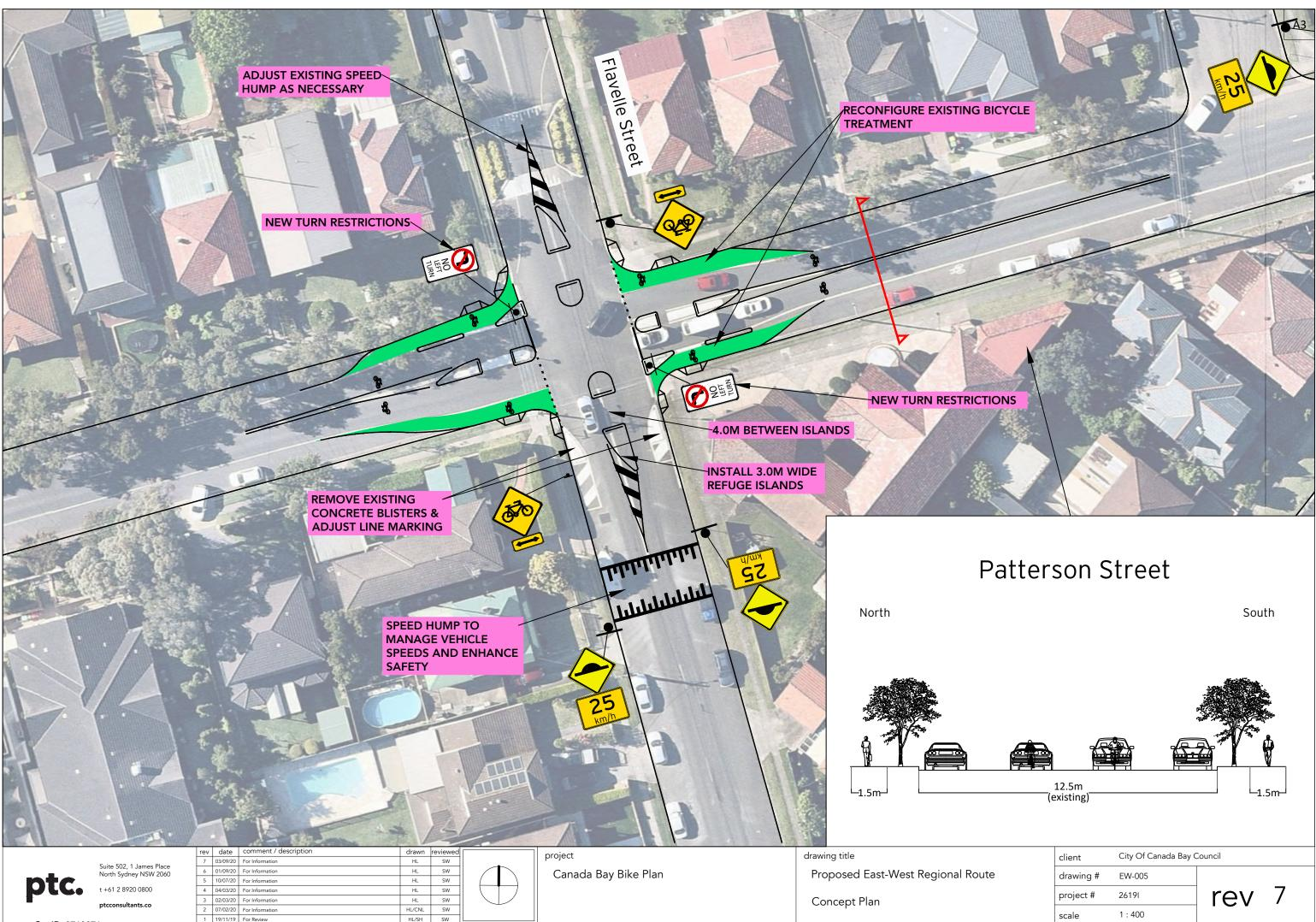
2 07/02/20 For Information 1 19/11/19 For Review

HL

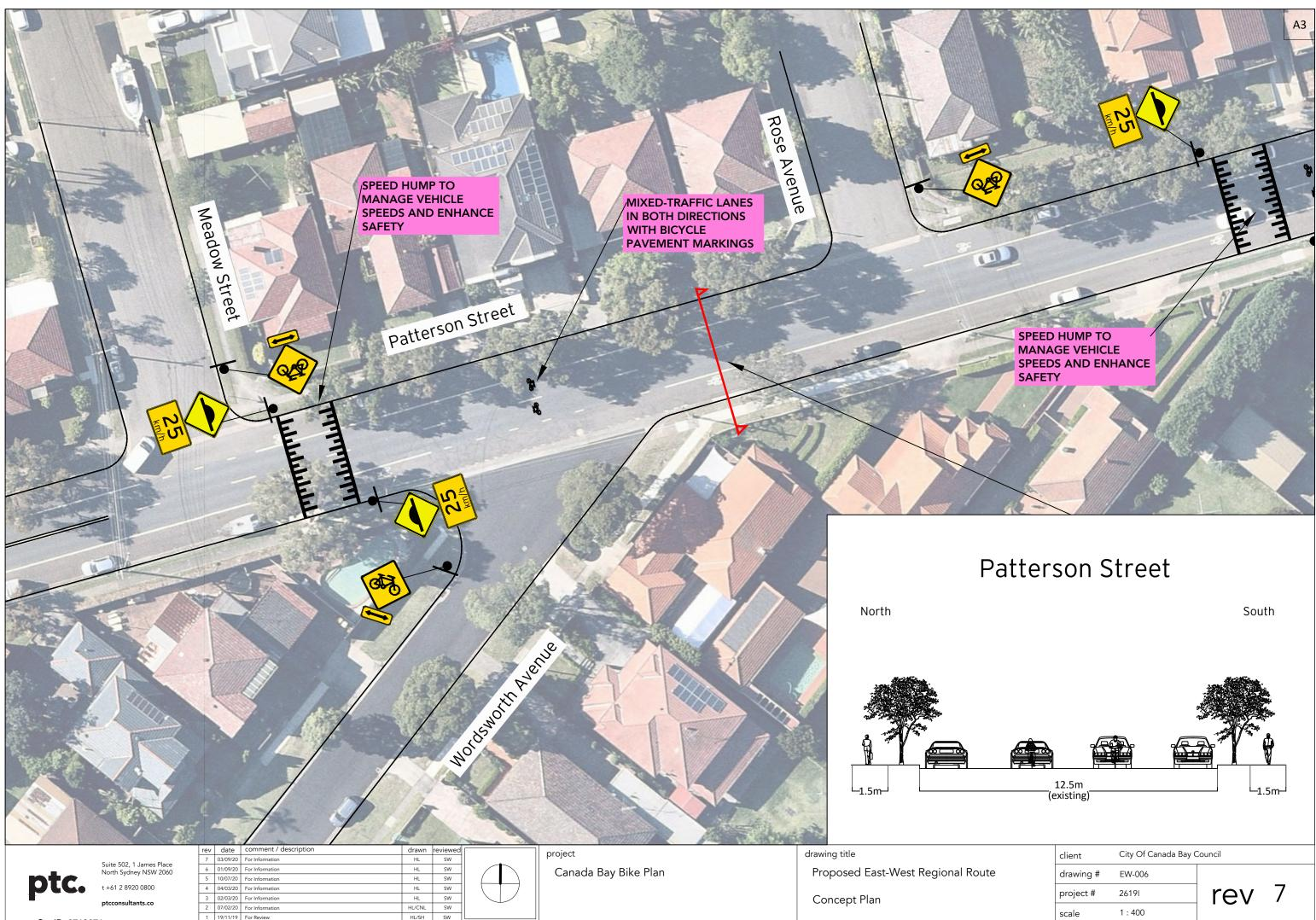
HL/CNL HL/SH SW

SW SW

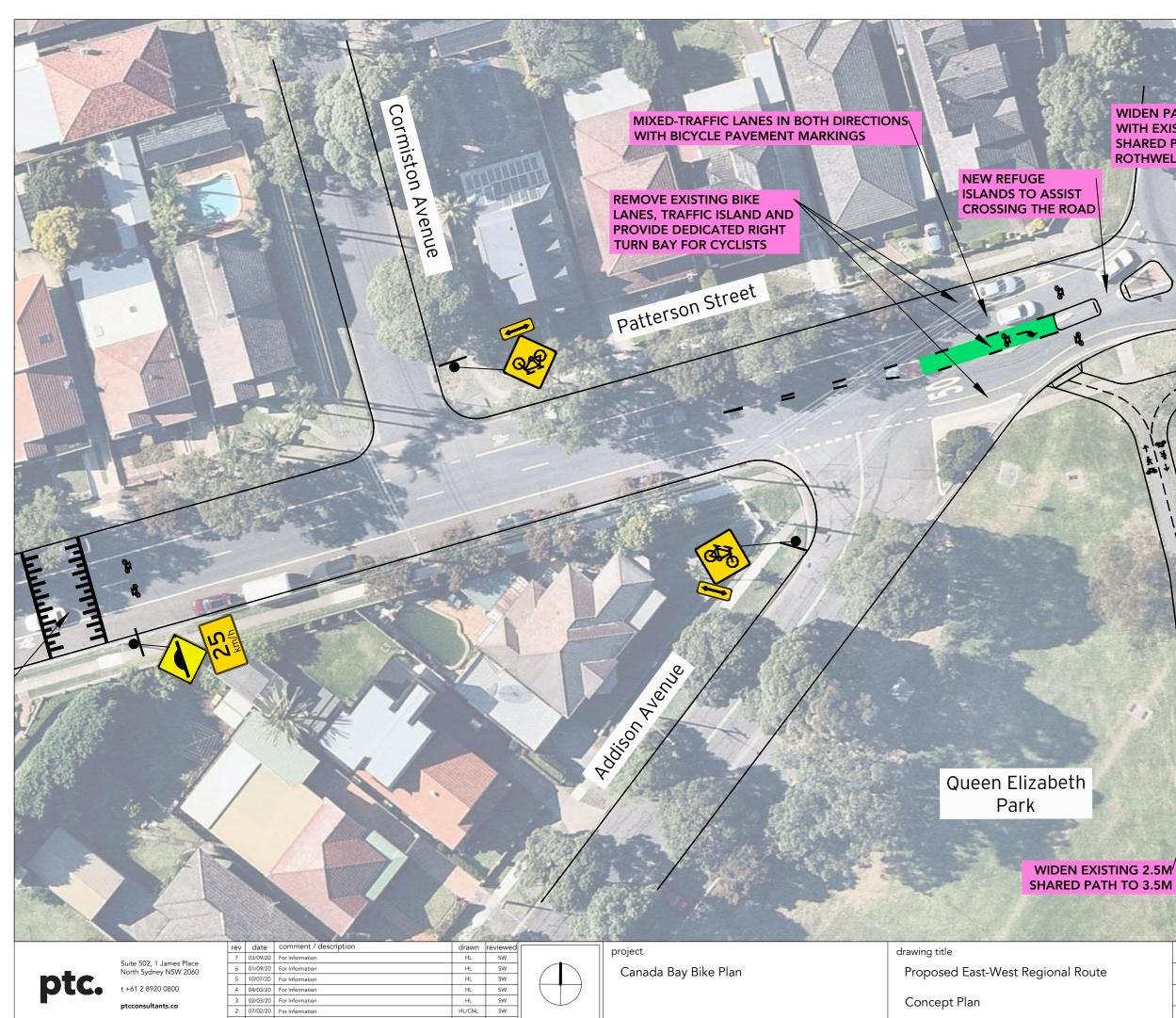
client	City Of Canada Bay Council		
drawing #	ng # EW-004		
project #	26191	rev	7
scale	1 : 400		



client	City Of Canada Bay Council		
drawing #	EW-005		
project #	26191	rev	7
scale	1 : 400		



client	City Of Canada Bay Council		
drawing #	EW-006		
project #	26191	rev	7
scale	1 : 400		



HL/SH

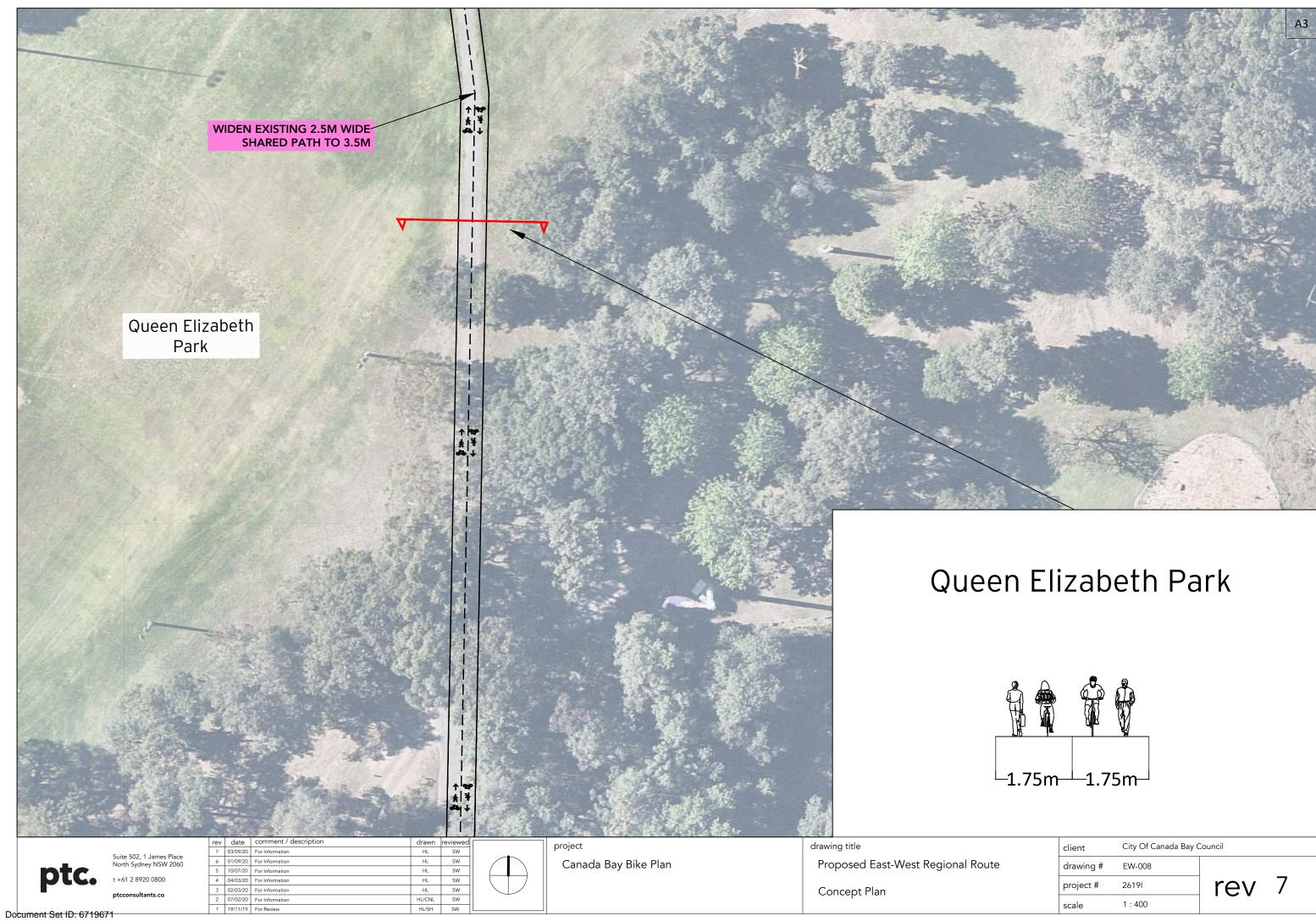
SW

1 19/11/19 For Review

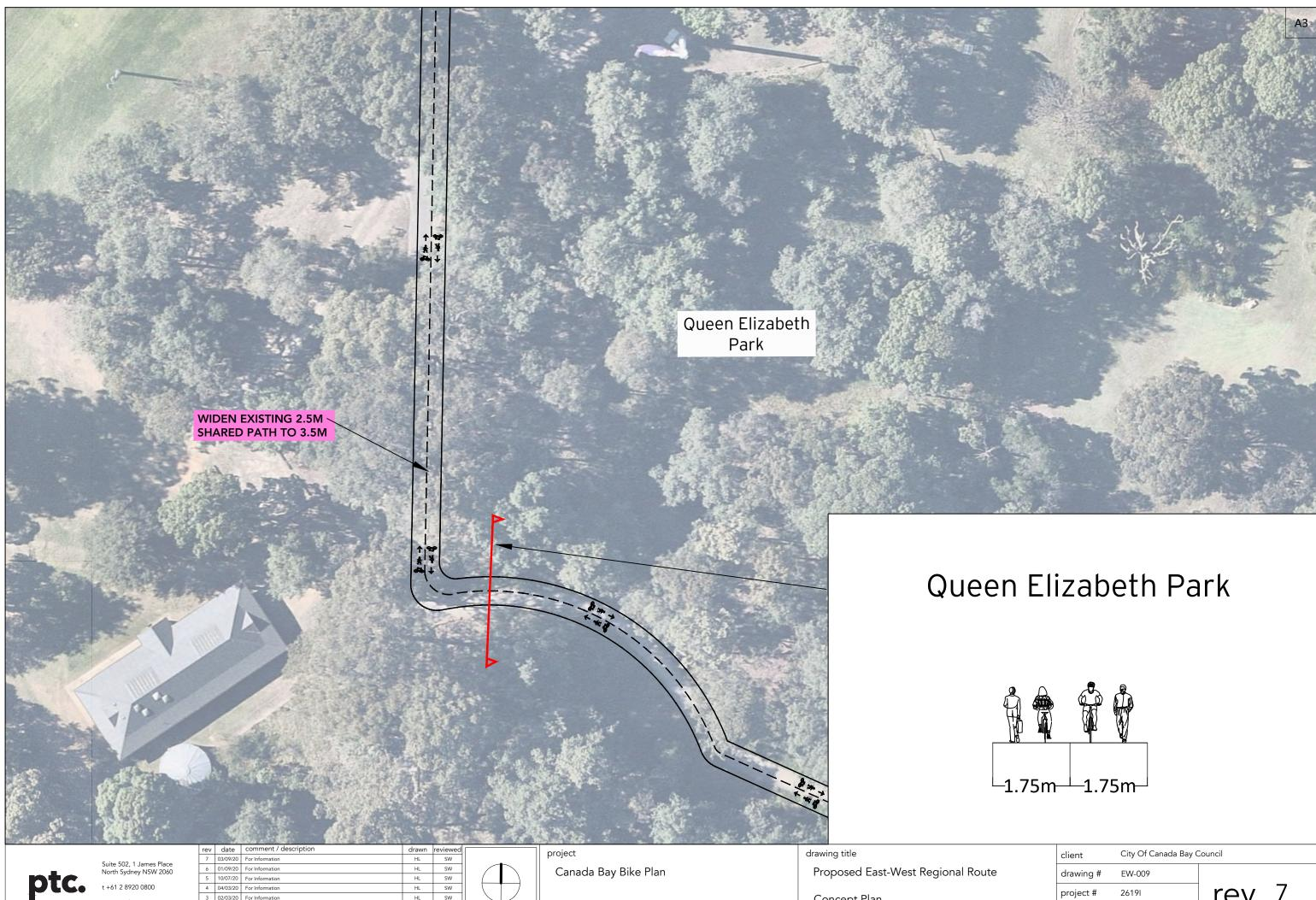
WIDEN PATH TO LINK WITH EXISTING SHARED PATH IN **ROTHWELL PARK**

A3

the set of	A REAL PROPERTY AND A REAL	and the second sec	the second second
client	City Of Canada Bay Council		
drawing #	EW-007		
project #	26191	rev	7
scale	1 : 400		



client	City Of Canada Bay Council		
drawing #	EW-008		
project #	26191	rev	7
scale	1 : 400		



Concept Plan

SW

SW

SW SW

SW

HL

HL

HL

HL/CNL

HL/SH

_	cument Set ID: 6719671
υ	cument Set ID. 67 1967 1
e,	rsion: 1. Version Date: 07/09/2020

10/07/20 For Information

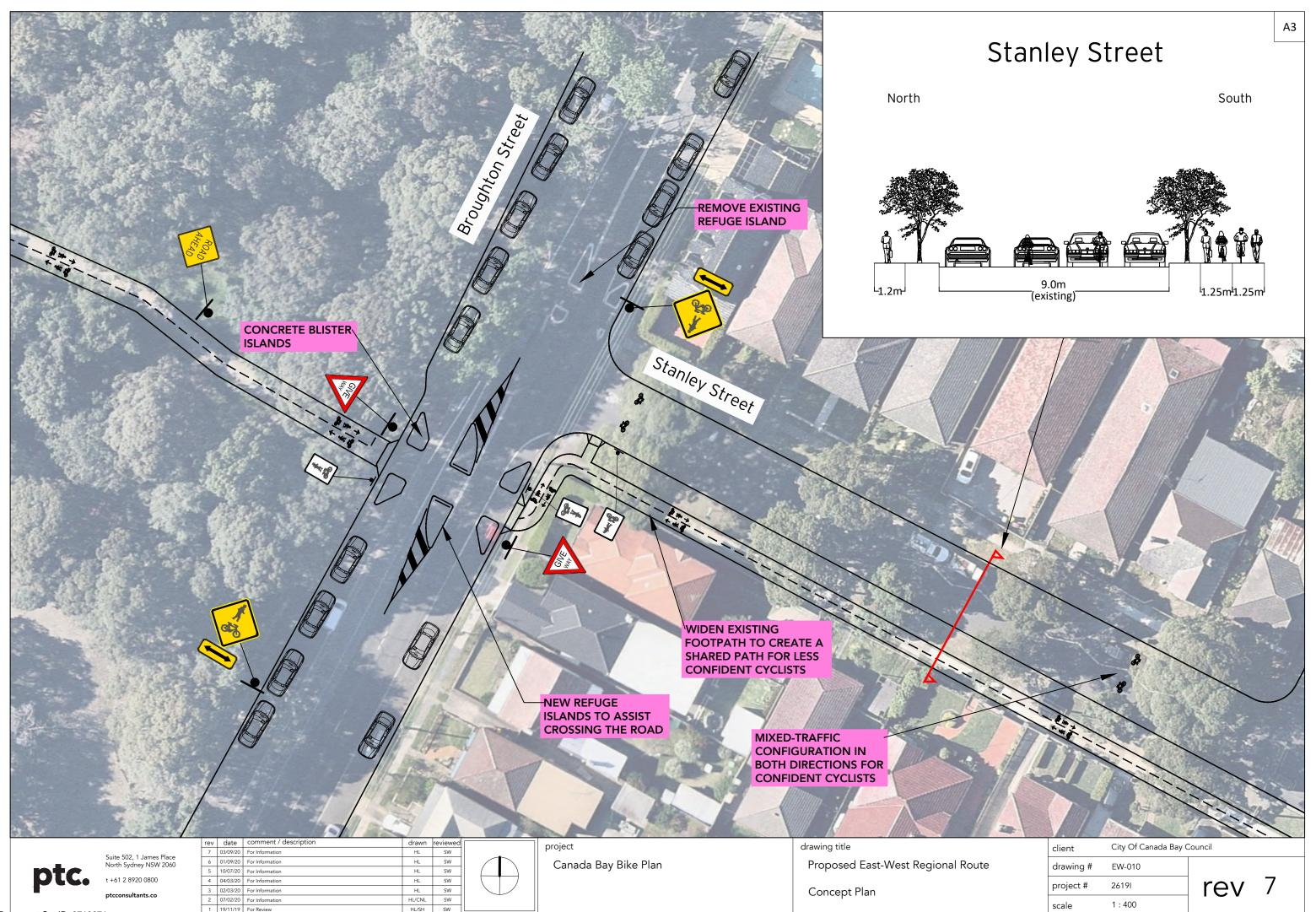
/03/20 For Information

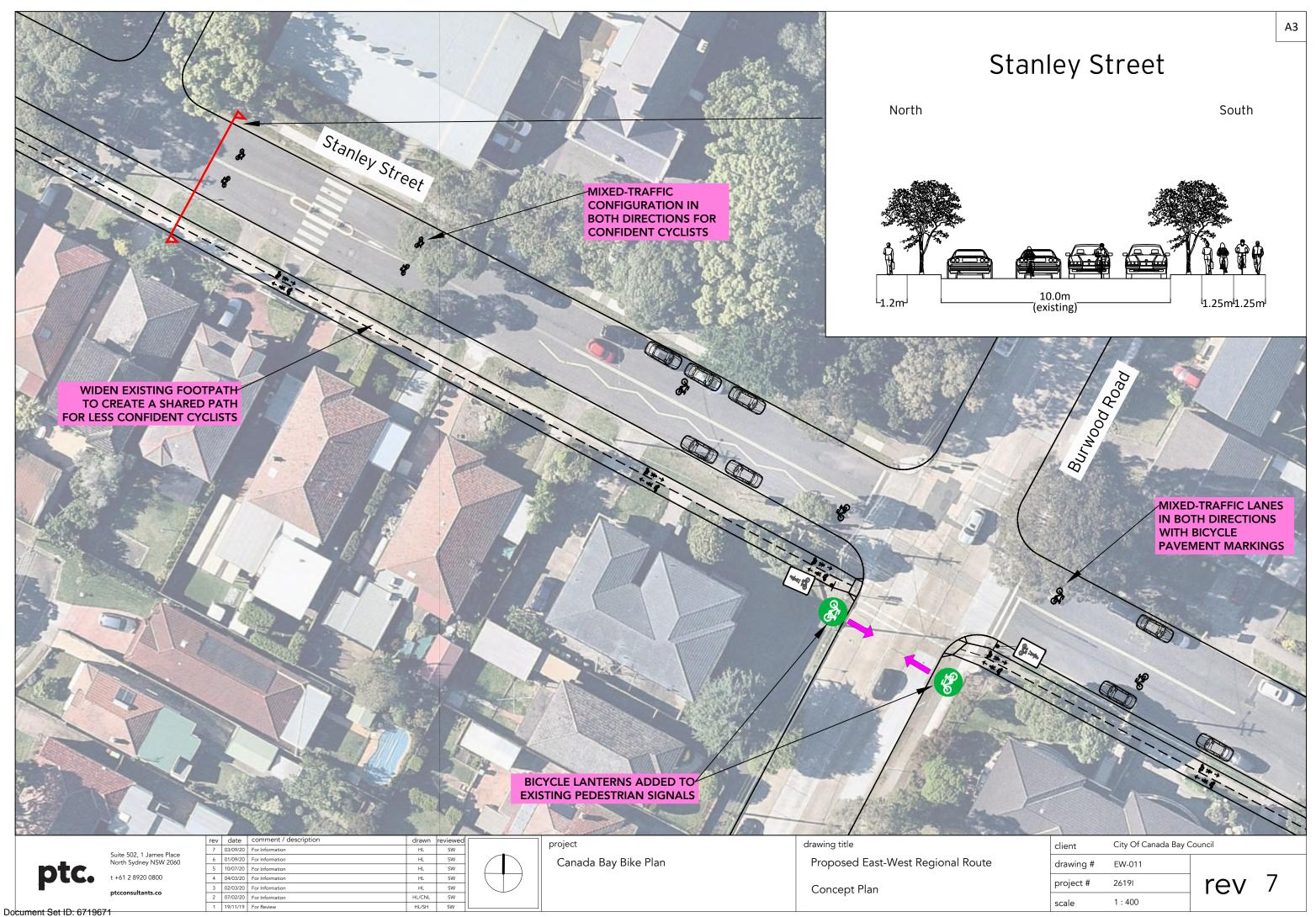
4 04/03/20 For Information

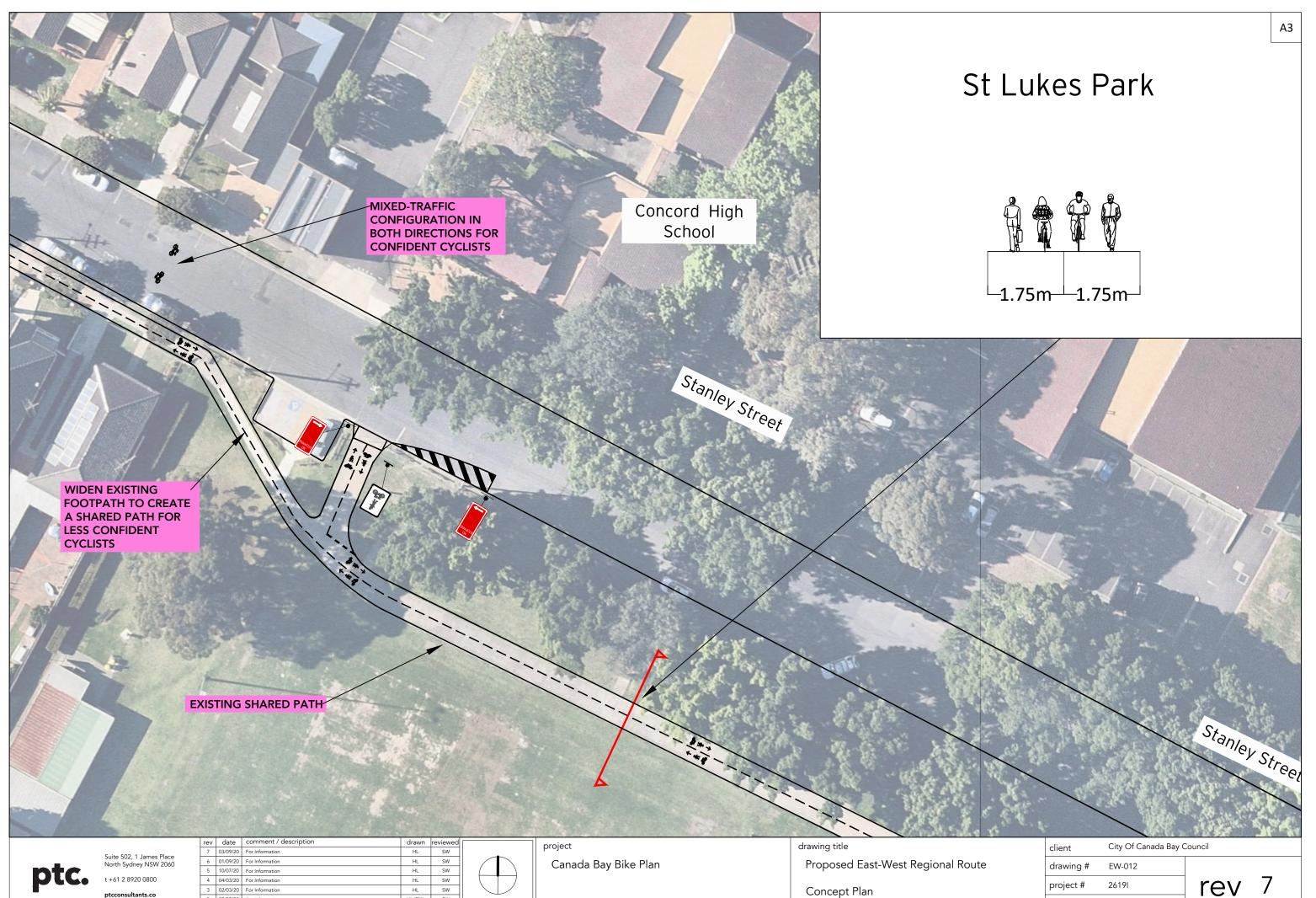
07/02/20 For Informati

19/11/19 For Re

client	City Of Canada Bay Council		
drawing #	EW-009		
project #	26191	rev	7
scale	1 : 400		







Concept Plan

HL SW

HL/CNL SW

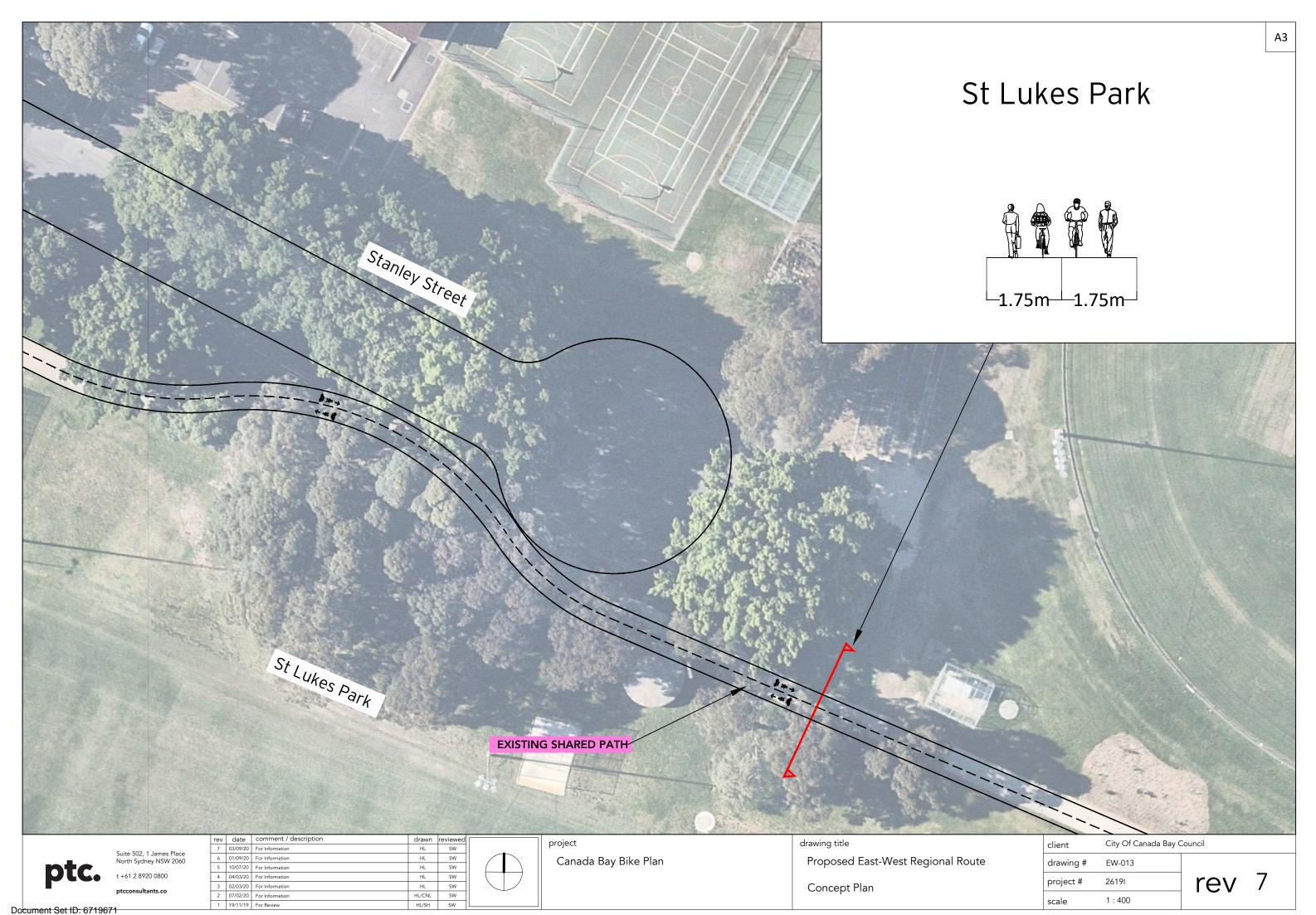
HL/SH SW

Document Set ID: 6719671 Version: 1, Version Date: 07/09/2020


3 02/03/20 For Information

2 07/02/20 For Information 1 19/11/19 For Review

client	City Of Canada bay C	Jouncii
drawing #	EW-012	
project #	26191	re'
scale	1 : 400	







	Suite 5 North
ptc.	t +61 2
	ntccor

02, 1 James Place Sydney NSW 2060	6	01/09/20	For Ir
Janey 11011 2000	5	10/07/20	For Ir
8920 0800	4	04/03/20	For Ir
sultants.co	3	02/03/20	For Ir
suitants.co	2	07/02/20	For Ir
	1	19/11/19	For R

03/09/20	For Information	HL
01/09/20	For Information	HL
10/07/20	For Information	HL
04/03/20	For Information	HL
02/03/20	For Information	HL
07/02/20	For Information	HL/CNL
19/11/19	For Review	HL/SH

SW

SW

SW

SW

Canada Bay Bike Plan

Concept Plan

Document Set ID: 6719671 Version: 1, Version Date: 07/09/2020

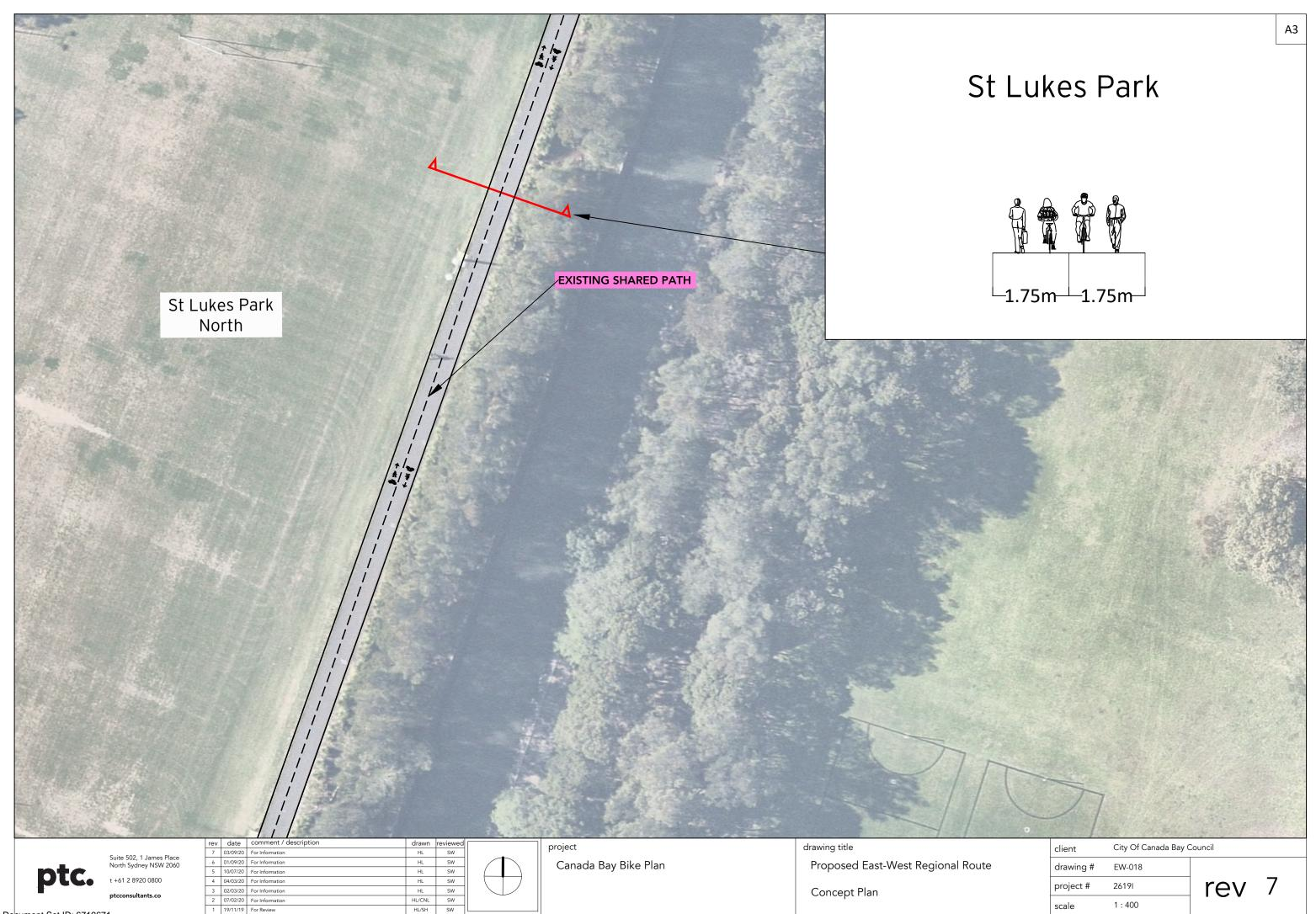
A3 St Lukes Park \mathbf{P} 6M └_1.75m└_1.75m┘

Cintra Park Netball Courts

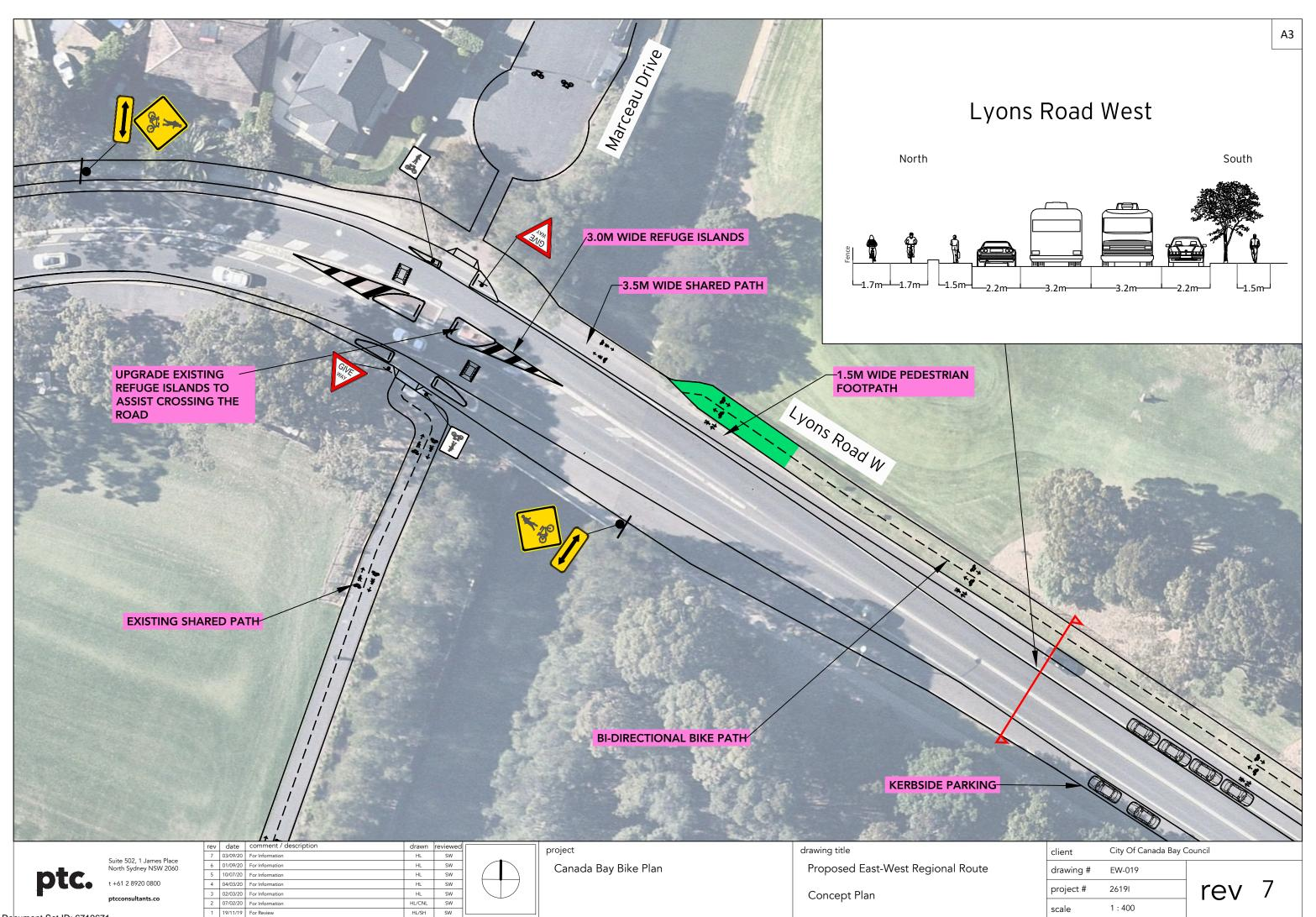
1 /			196-6
client	City Of Canada Bay C	Council	
drawing #	EW-015		
project #	26191	rev	7
scale	1 : 400		



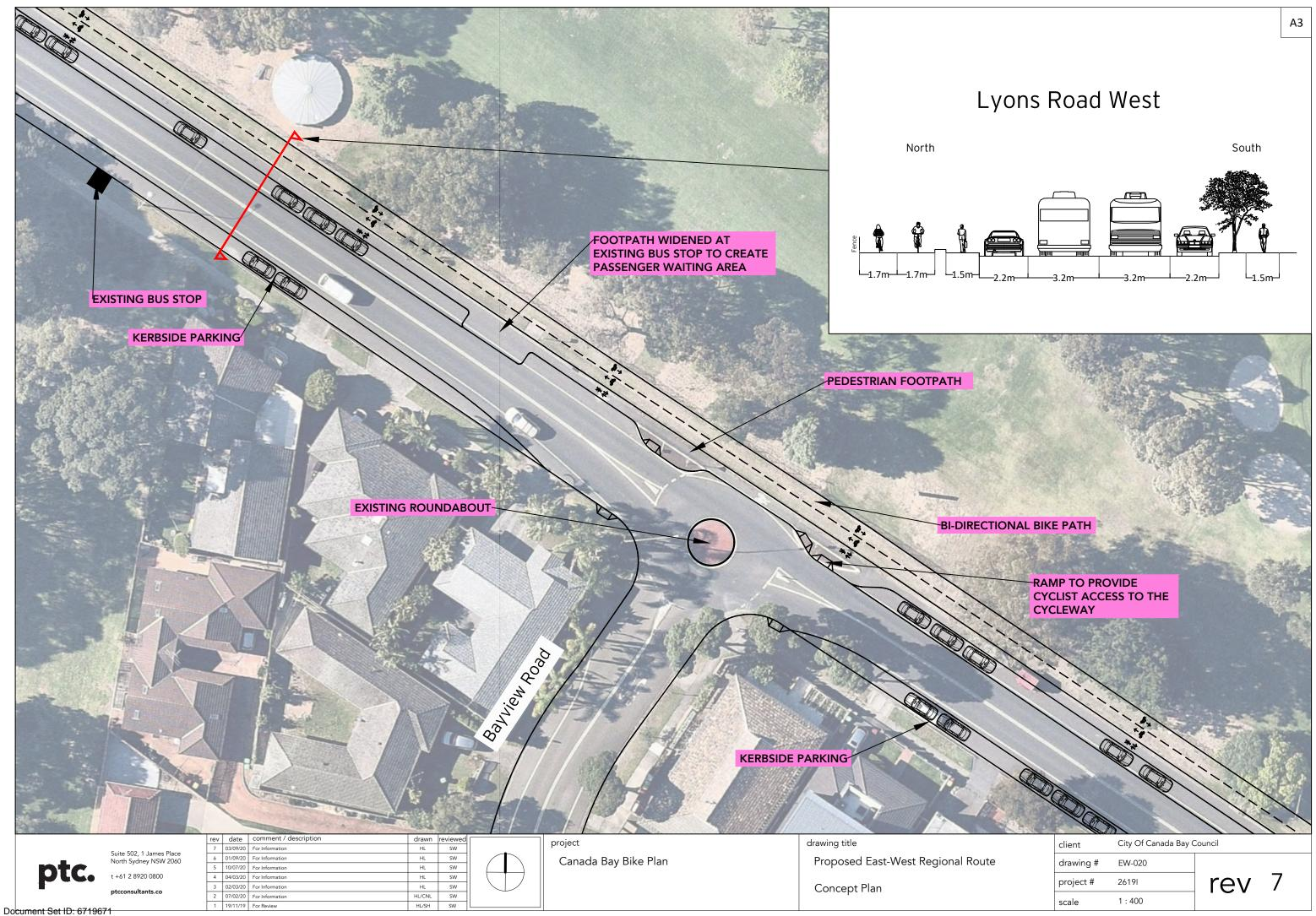


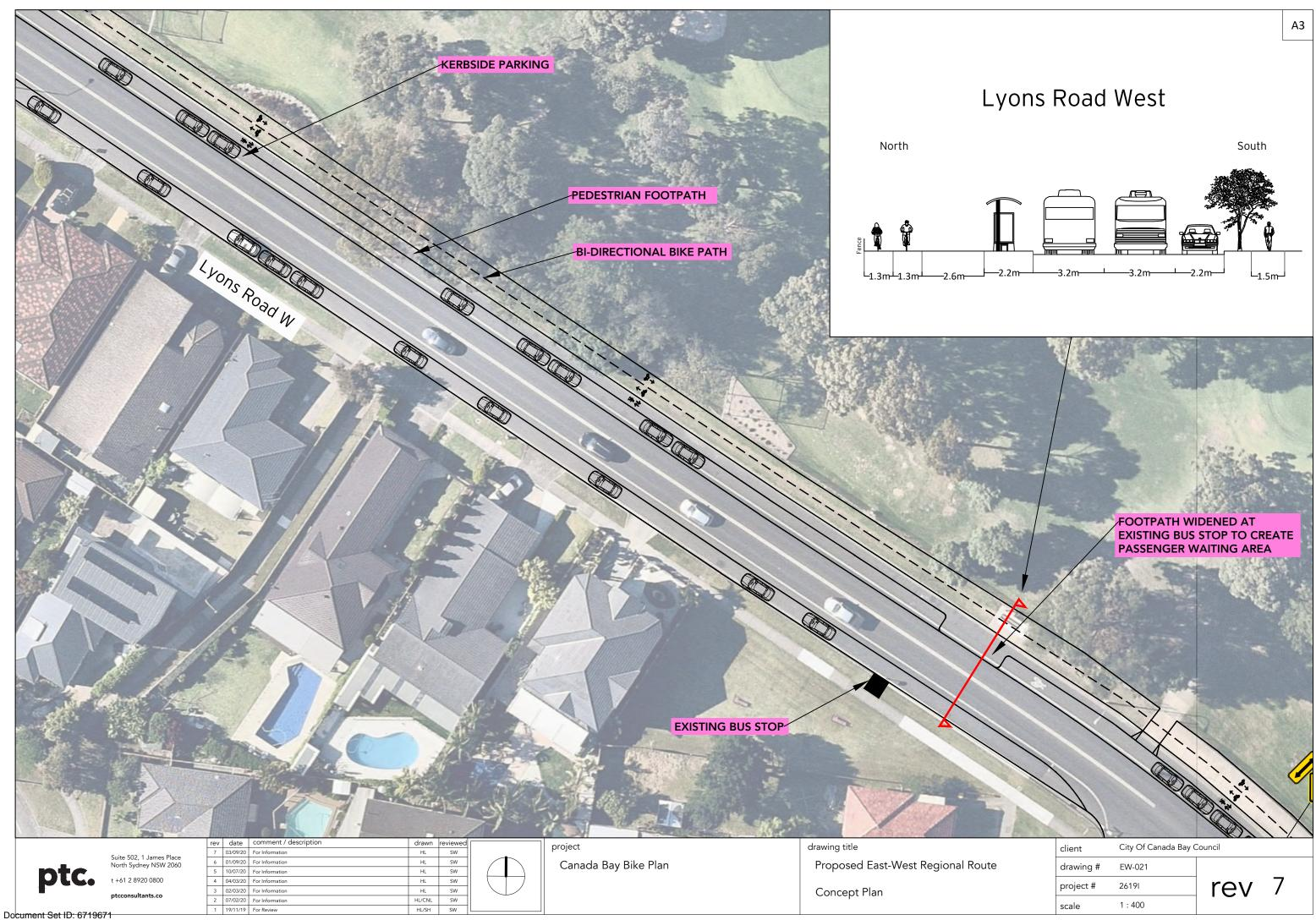


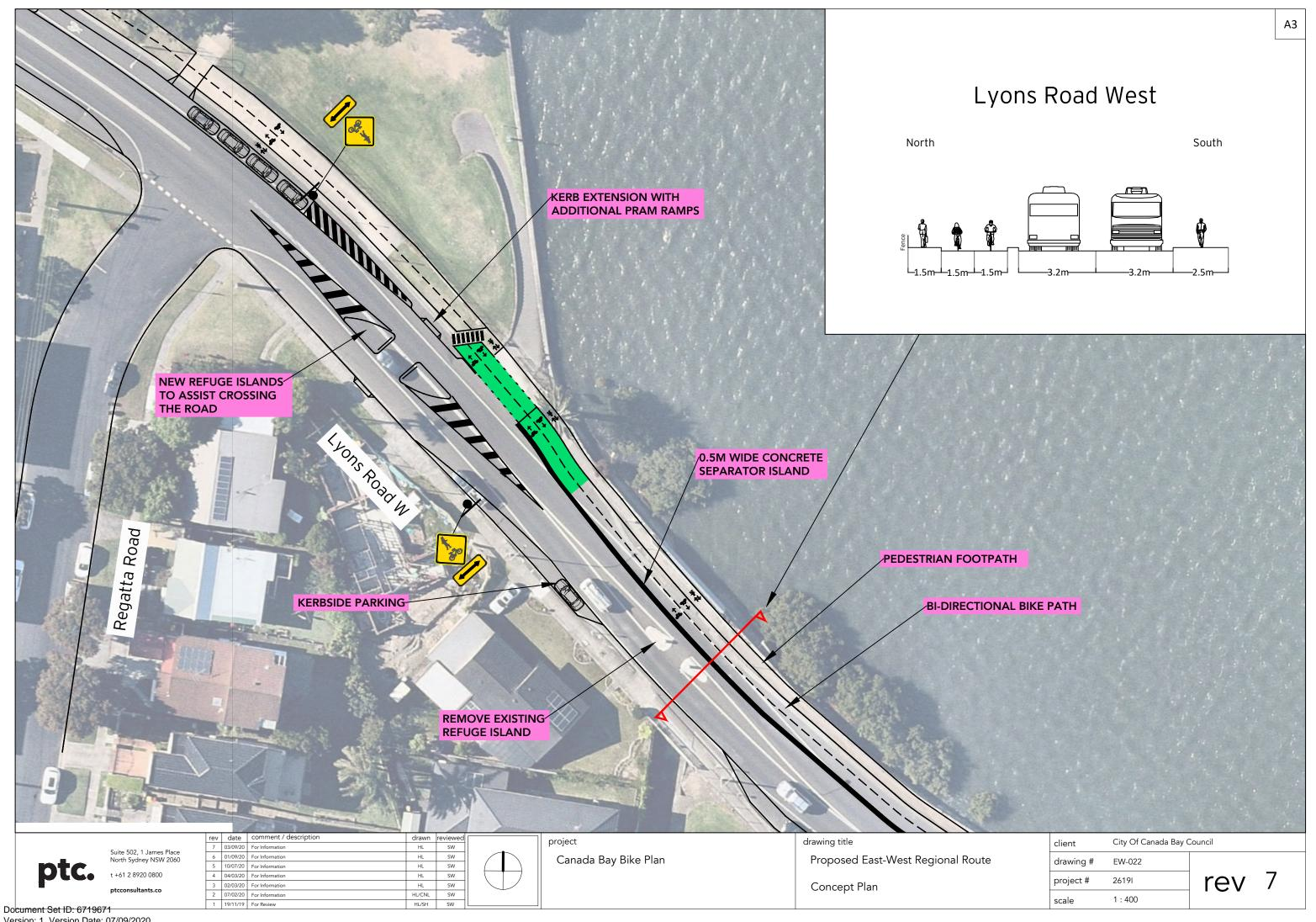
Document Set ID: 6719671	_
Version: 1, Version Date: 07/09/2020	

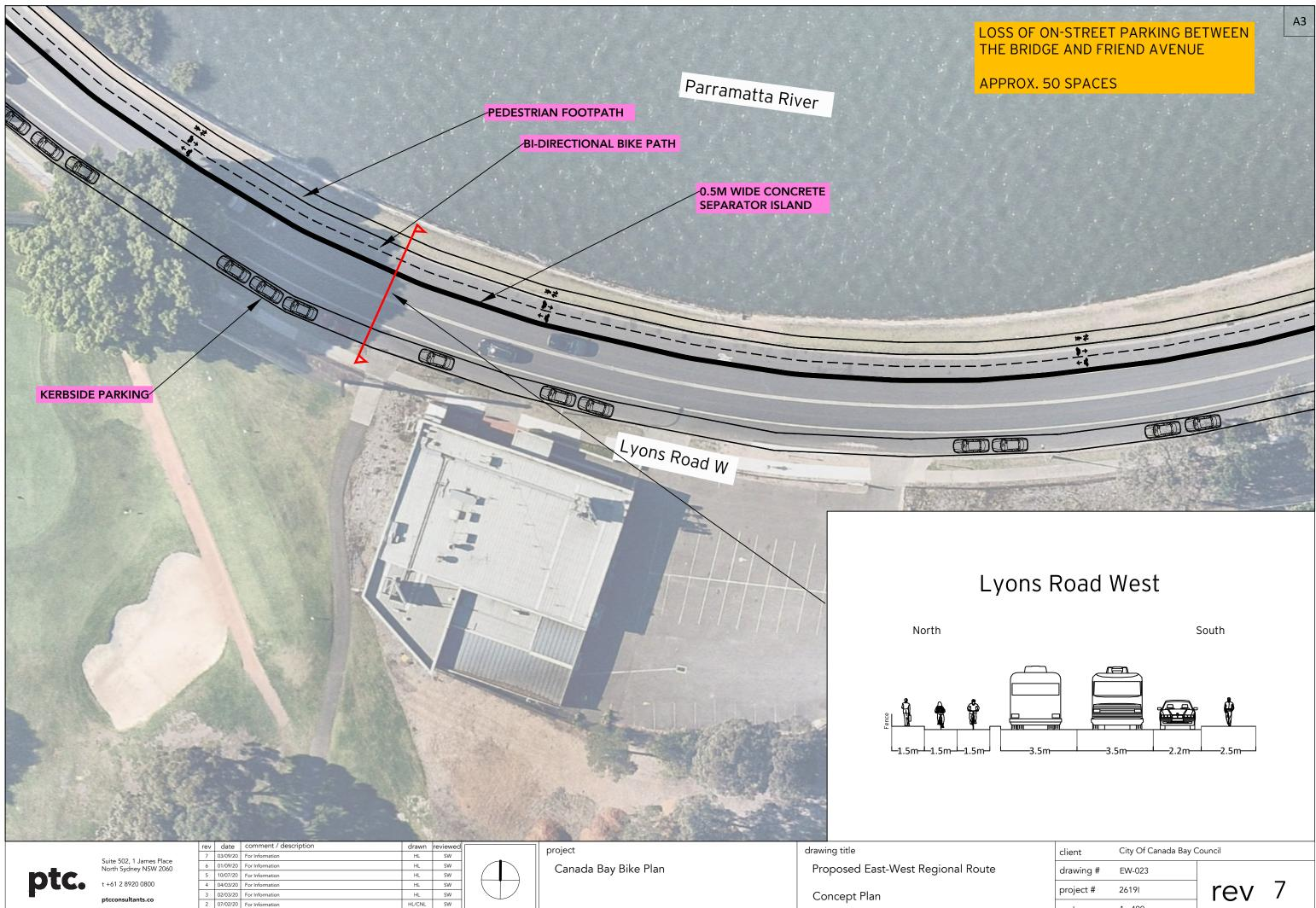


Document Set ID: 6/196/1	1
Version: 1, Version Date: 07/09/2020	







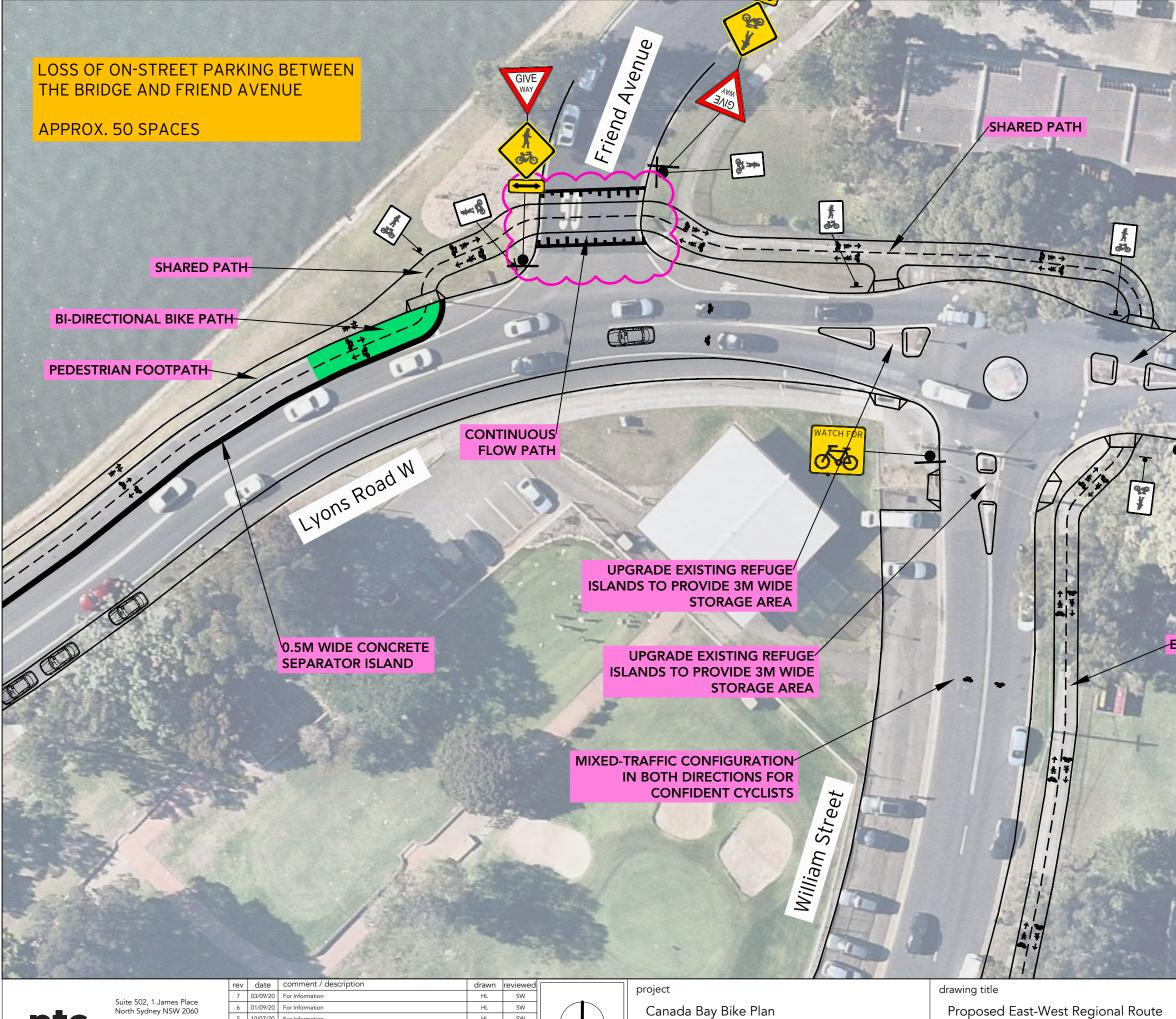


2 07/02/20 For Information 1 19/11/19 For Review

HL/SH

SW

client	City Of Canada Bay C		
drawing #	EW-023		
project #	26191	rev	7
scale	1 : 400		



		rev	date	comment / description	drawn	reviewed	project	drawing title
	Suite 502, 1 James Place	7	03/09/20	For Information	HL	SW		
_	North Sydney NSW 2060	6	01/09/20	For Information	HL	SW	Canada Bay Bike Plan	Proposed East-West Re
ptc.		5	10/07/20	For Information	HL	SW		
	t +61 2 8920 0800	4	04/03/20	For Information	HL	SW		1
		3	02/03/20	For Information	HL	SW		Concept Plan
	ptcconsultants.co	2	07/02/20	For Information	HL/CNL	SW		
	74	1	19/11/19	For Review	HL/SH	SW		1

UPGRADE EXISTING REFUGE ISLANDS TO PROVIDE 3M WIDE STORAGE AREA

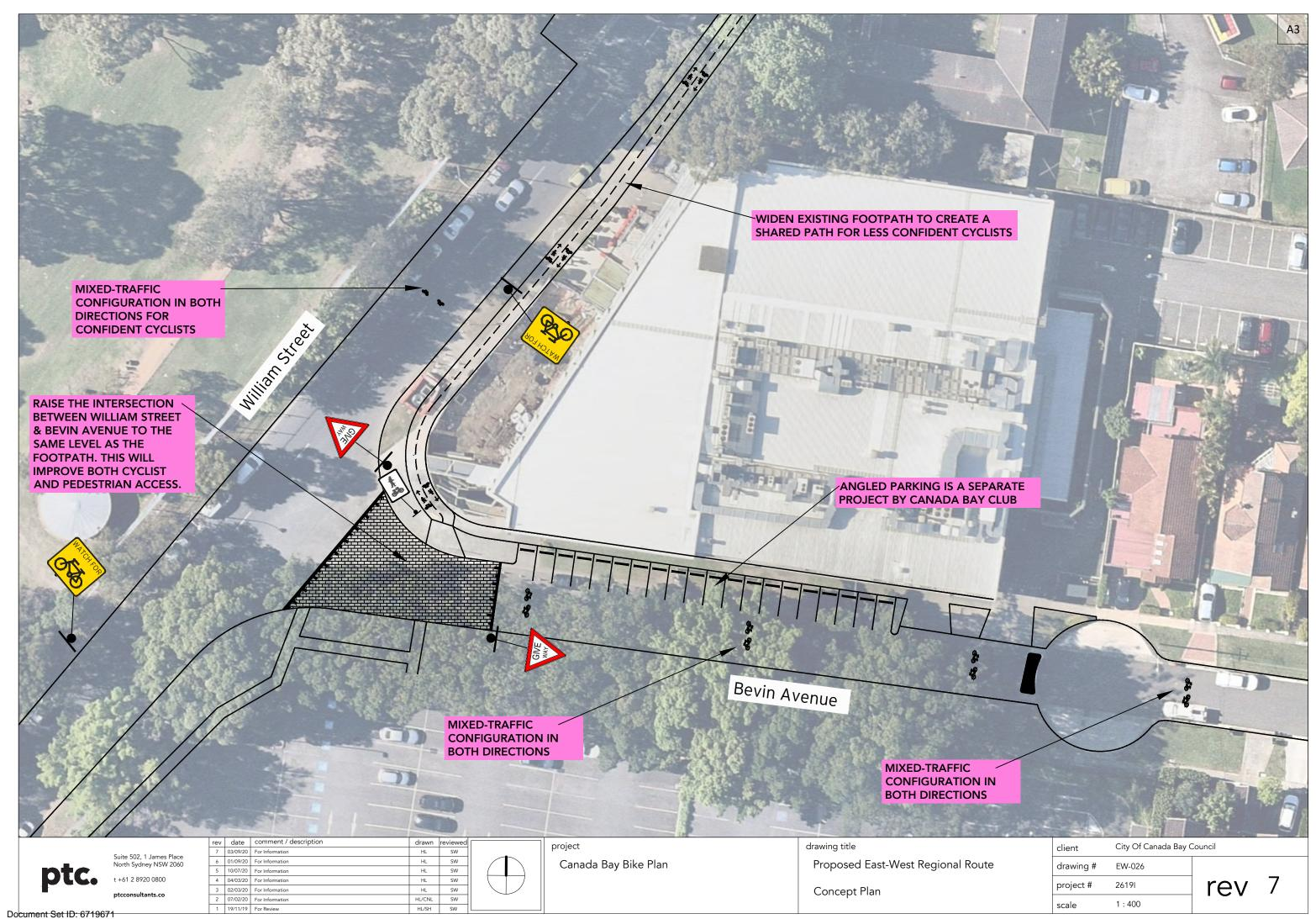
A3

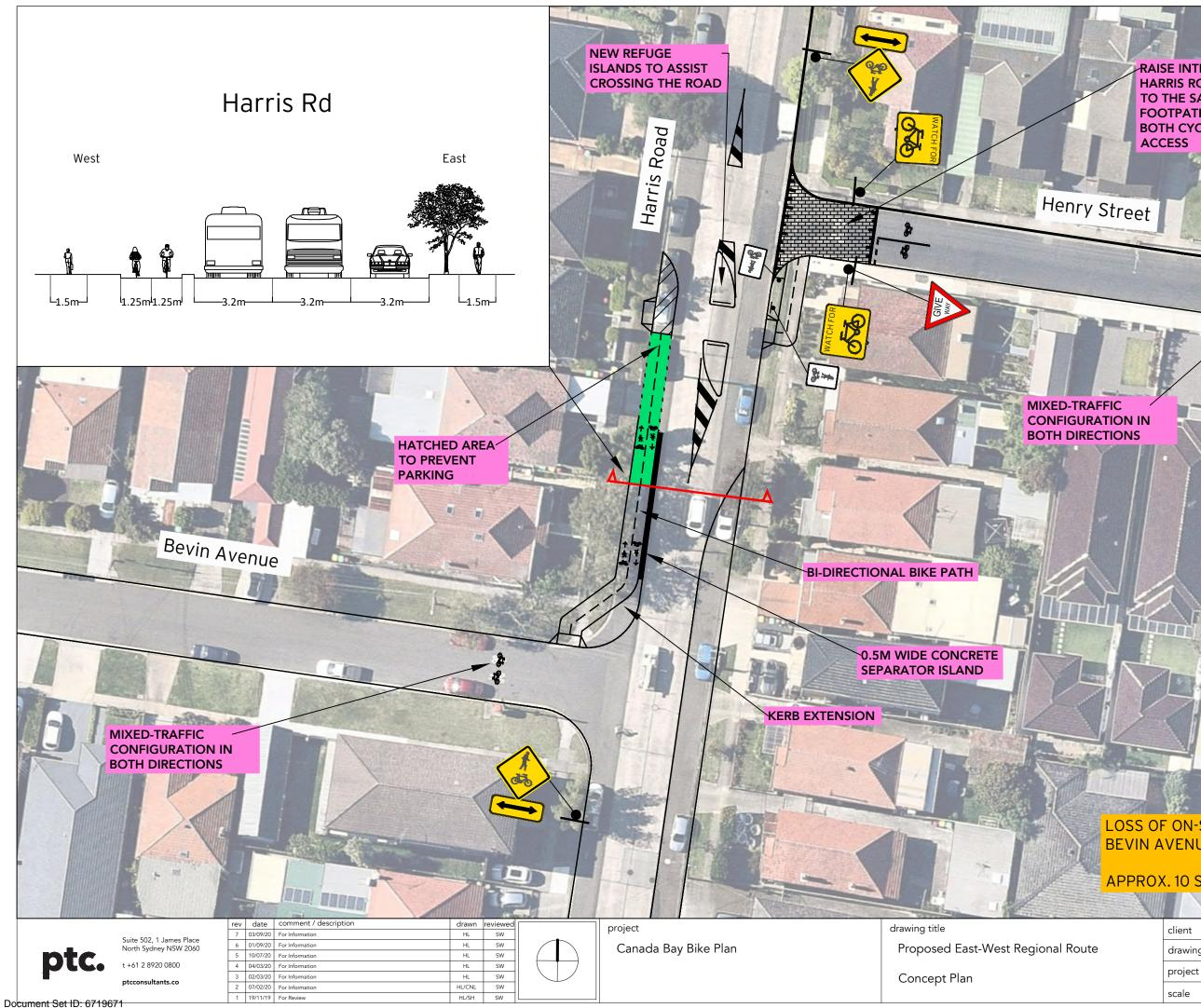


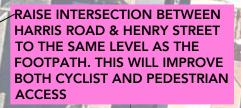
EXISTING SHARED PATH

And a second		A LET & COMPANY
client	City Of Canada Bay Council	
drawing #	EW-024	
project #	26191	rev 7
scale	1 : 400	





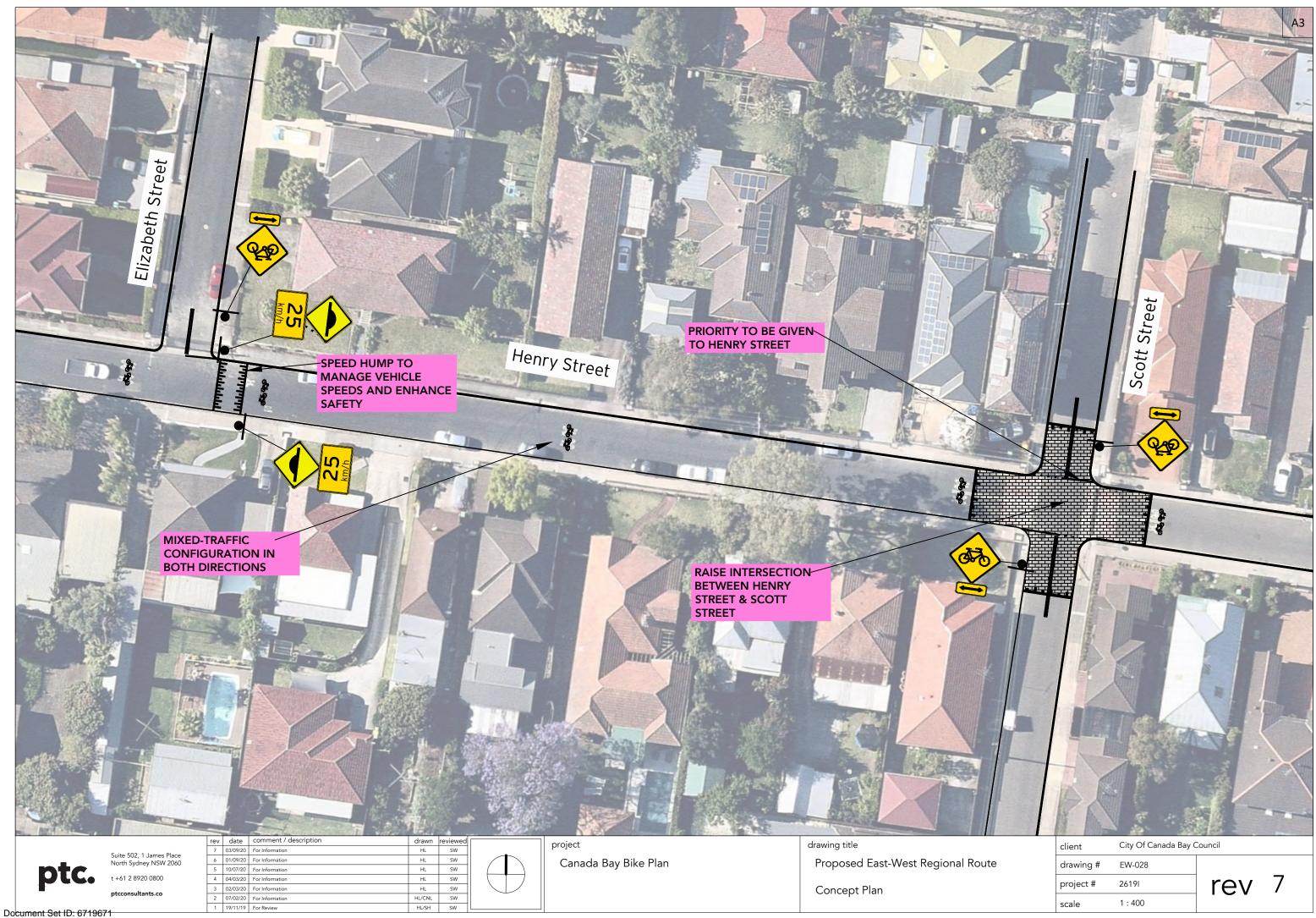


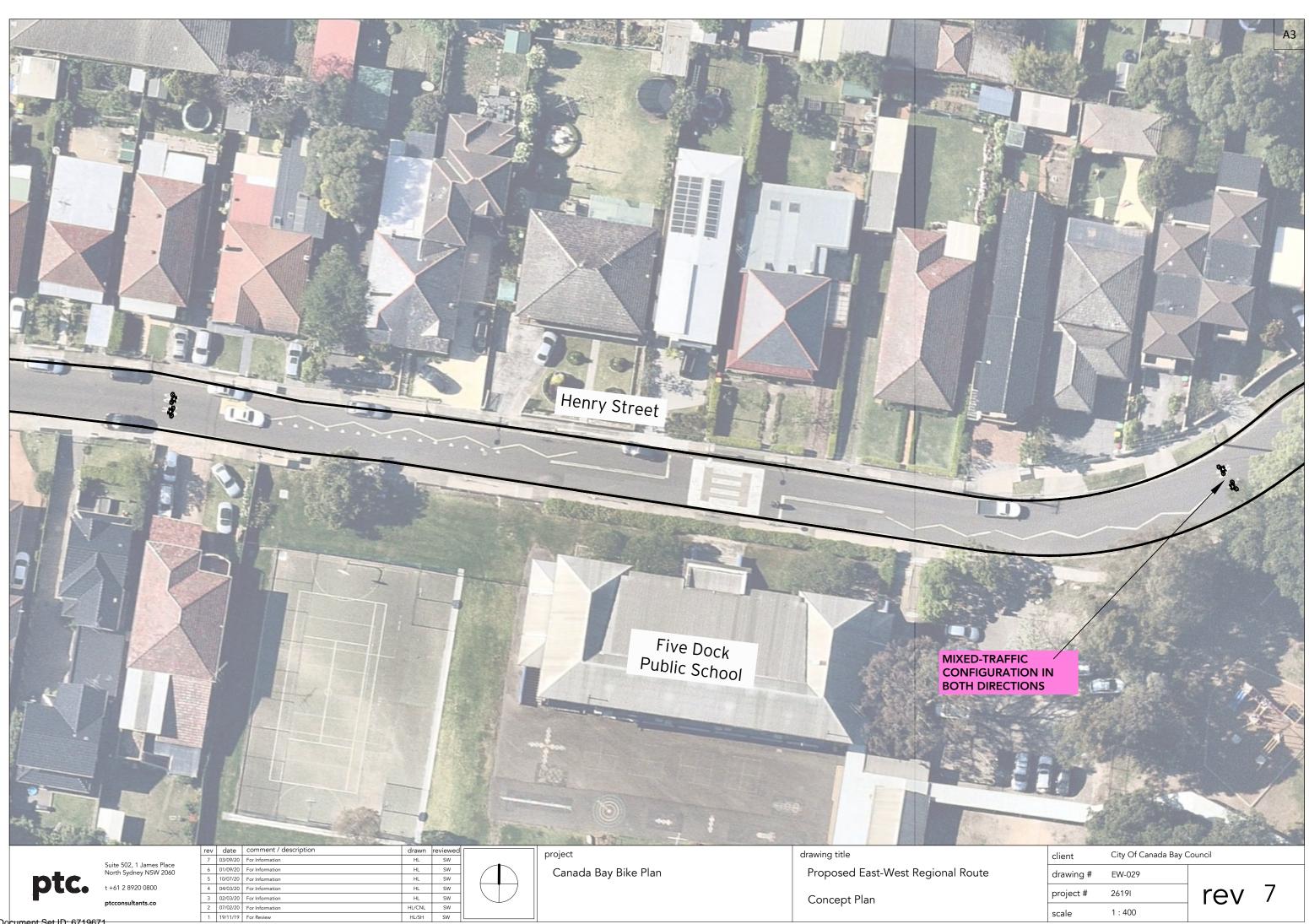


LOSS OF ON-STREET PARKING BETWEEN **BEVIN AVENUE AND HENRY STREET**

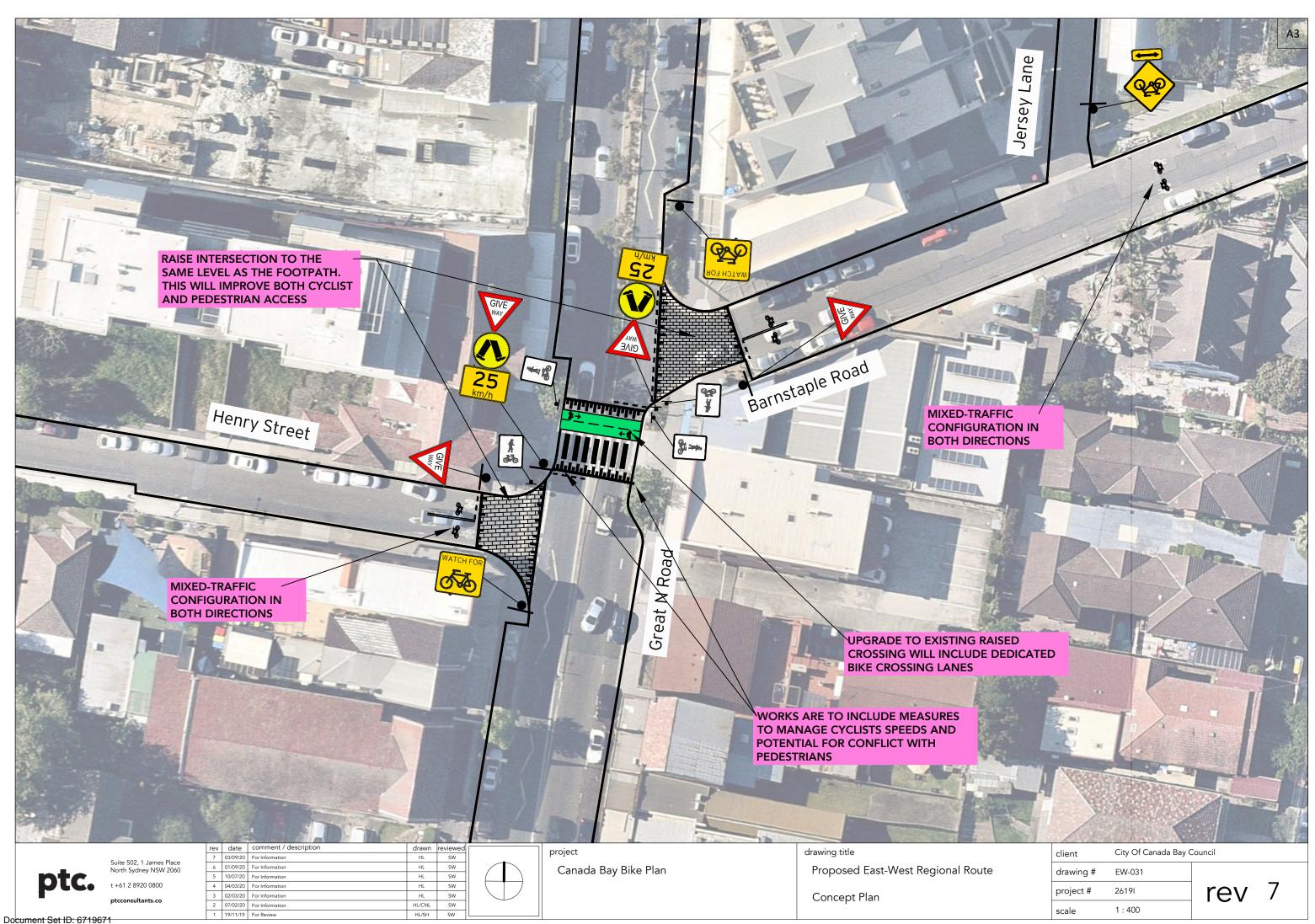
APPROX. 10 SPACES

client	City Of Canada Bay Council		
drawing #	EW-027		
project #	26191	rev	7
scale	1 : 400		









RAISED INTERSECTION BETWEEN BARNSTAPLE ROAD AND SUTTON STREET TO MANAGE VEHICLE SPEEDS AND ENHANCE SAFETY

RAISED INTERSECTION BETWEEN BARNSTAPLE ROAD AND WATERVIEW STREET TO MANAGE VEHICLE SPEEDS AND ENHANCE SAFETY

> MIXED-TRAFFIC **CONFIGURATION IN** BOTH DIRECTIONS

Suite 502, 1 James Place North Sydney NSW 2060 ptc.

ptcconsultants.co	
t +61 2 8920 0800	

6 01/09/20 For Information

4 04/03/20 For Information

3 02/03/20 For Information

2 07/02/20 For Information

1 19/11/19 For Review

10/07/20 For Information

Document Set ID: 6719671 Version: 1, Version Date: 07/09/2020
 rev
 date
 comment / description

 7
 03/09/20
 For Information
drawn reviewed HL SW SW HL HL SW SW HL HL SW SW HL/CNL HL/SH SW

Waterview Street

5300

Canada Bay Bike Plan

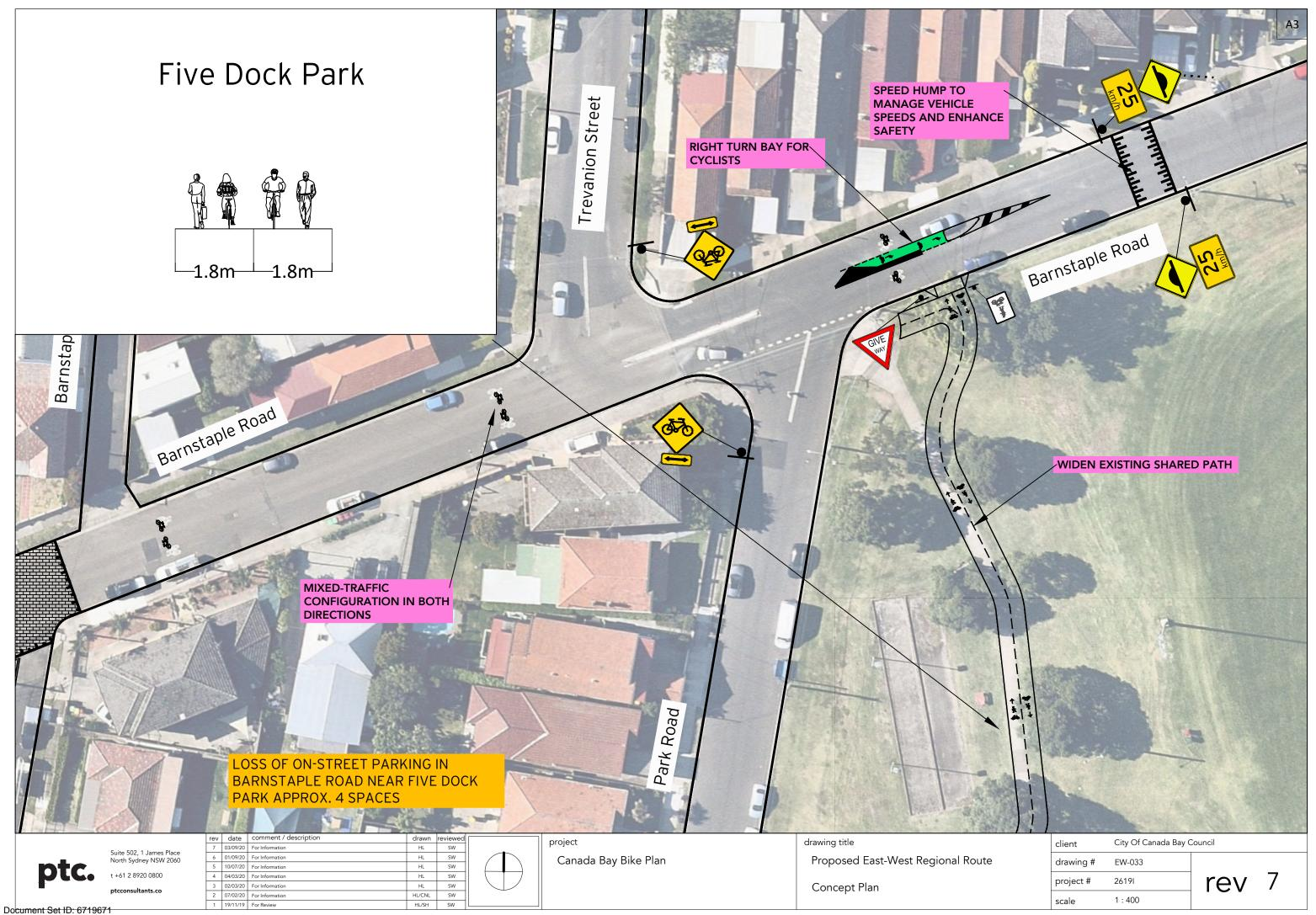
project

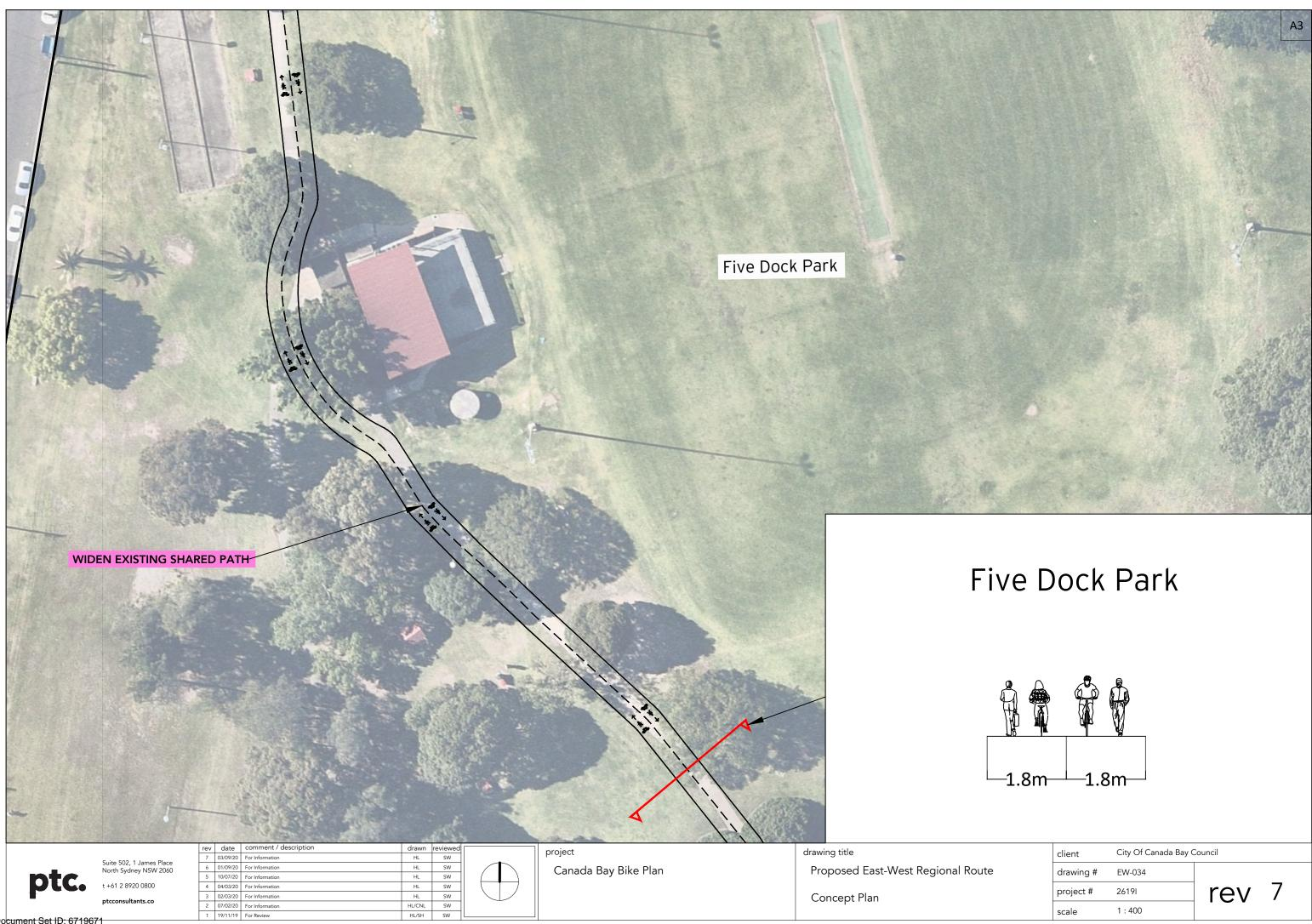
Barnstaple Road

drawing title Proposed East-West Regional Route

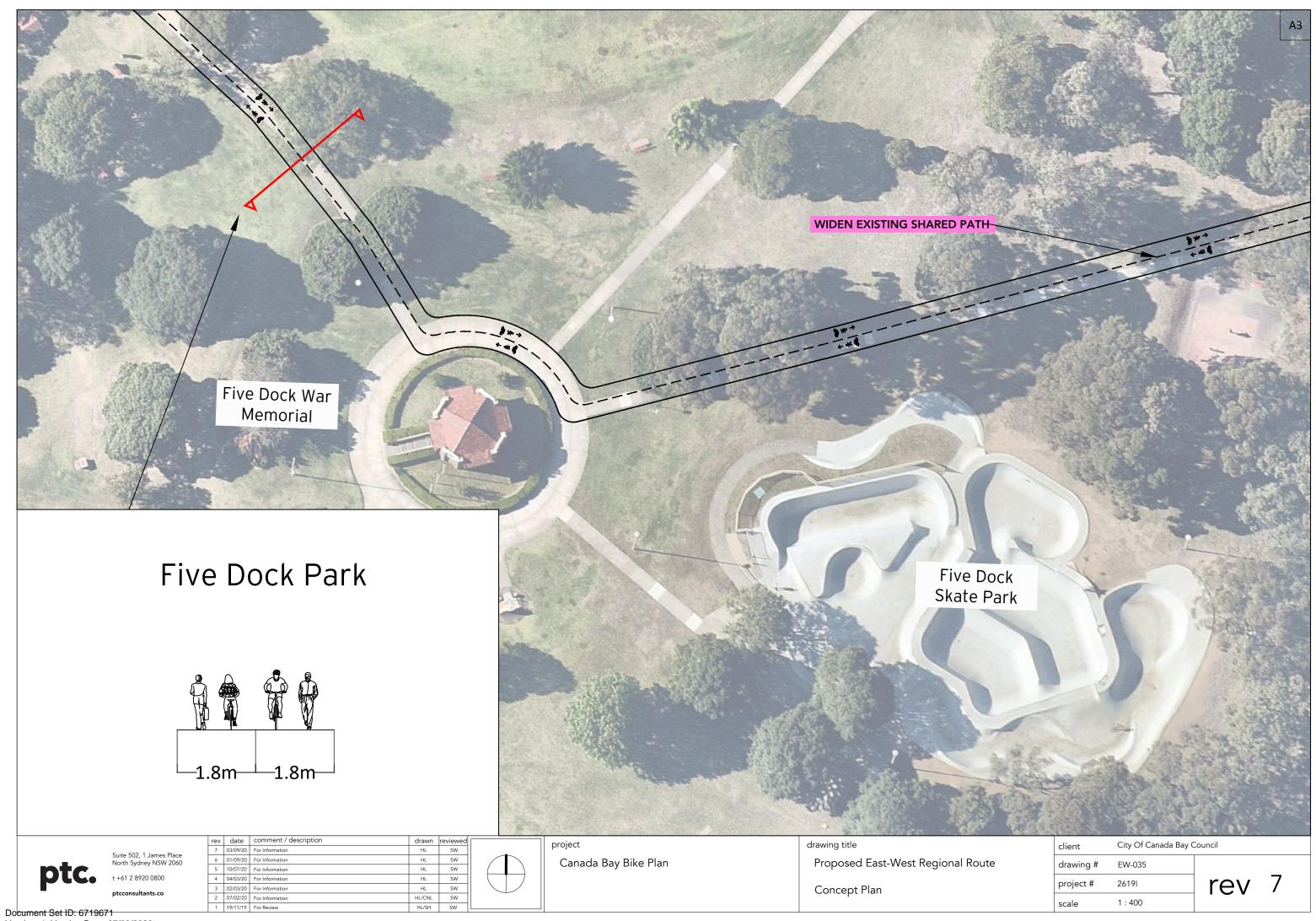
Concept Plan

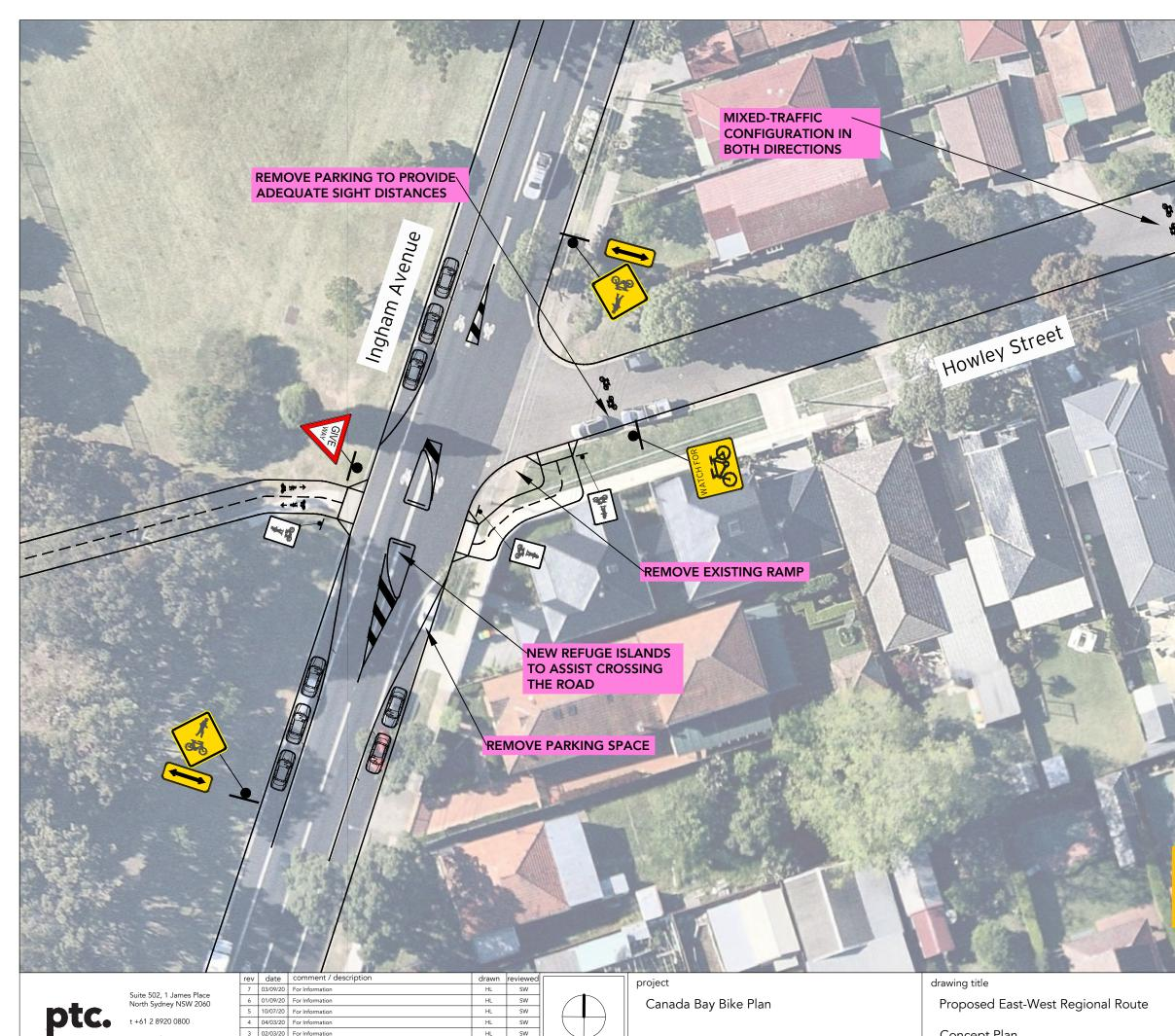






cli	ient	City Of Canada Bay Council		
dr	rawing #	EW-034		
pr	roject #	26191	rev	7
sc	ale	1 : 400		





HL

HL/CNL

HL/SH

SW

SW

SW

3 02/03/20 For Information

2 07/02/20 For Information

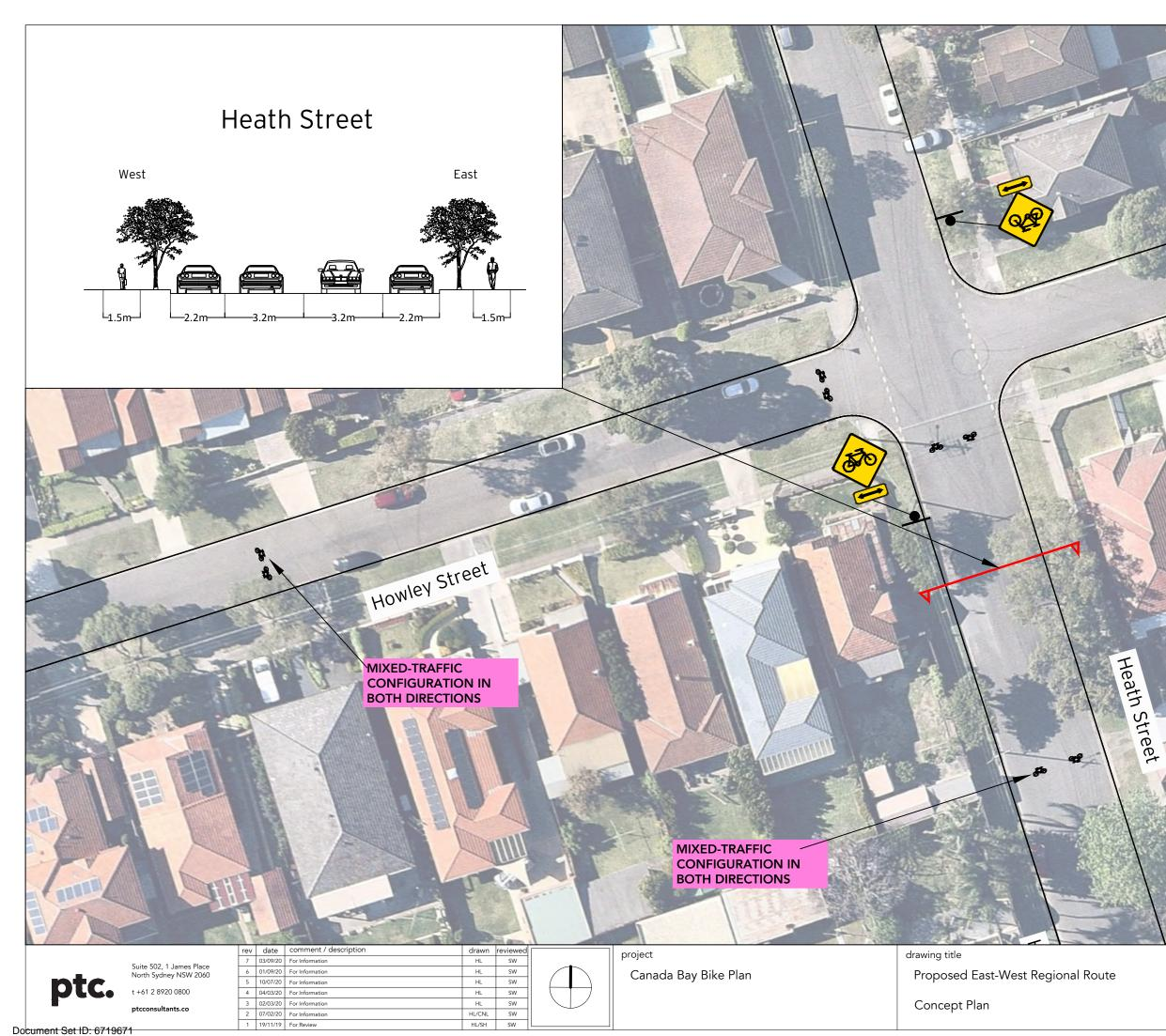
1 19/11/19 For Review

LOSS OF ON-STREET PARKING IN **INGHAM AVENUE AND HOWLEY STREET**

7 SPACES

Concept Plan

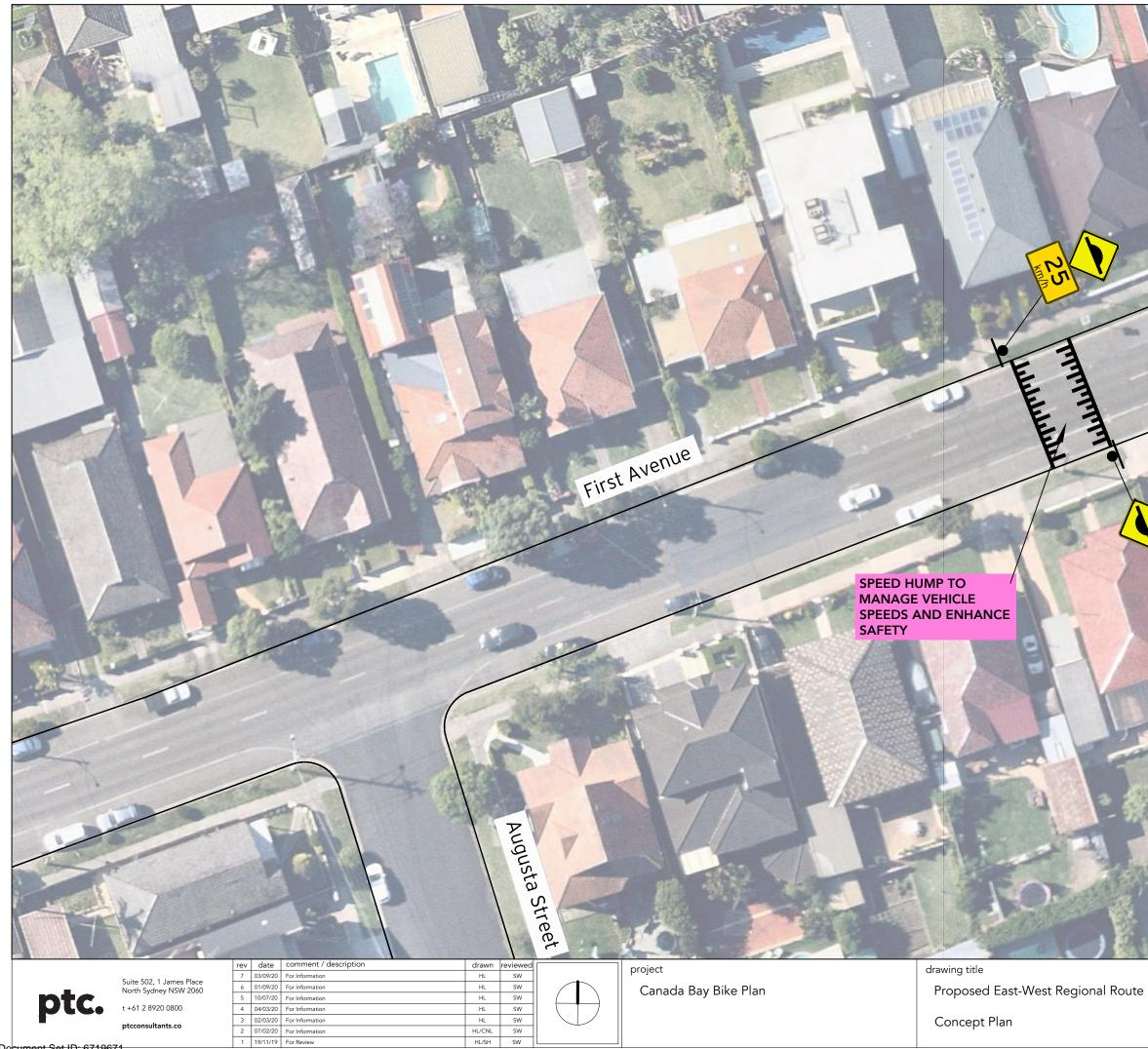
client	City Of Canada Bay Council		
drawing #	EW-036		
project #	26191	rev	7
scale	1 : 400		





rev 7

client	City Of Ca
drawing #	EW-037
project #	26191
scale	1 : 400





RAISED INTERSECTION BETWEEN FIRST AVENUE & HEATH STREET TO MANAGE VEHICLE SPEEDS AND ENHANCE SAFETY

> SPEED HUMP TO MANAGE VEHICLE SPEEDS AND ENHANCE SAFETY

'NO STOPPING' AREAS TO PROVIDE VEHICLE PASSING **OPPORTUNITY**

BIKE PATH FOR NORTHBOUND UPHILL CYCLISTS

Heath Street

بببيليليل

Heath Street

drawn reviewed HL SW

HL

HL

HL

HL

HL/CNL

HL/SH

SW

SW

SW

SW SW

SW

0.5M WIDE CONCRETE SEPARATOR ISLAND

rev date comment / description

03/09/20 For Information

10/07/20 For Information

6 01/09/20 For Information

4 04/03/20 For Information

3 02/03/20 For Information

2 07/02/20 For Information

1 19/11/19 For Review

MIXED-TRAFFIC **CONFIGURATION IN** SOUTHBOUND **DOWNHILL DIRECTION**

Canada Bay Bike Plan

project

P

Suite 502, 1 James Place North Sydney NSW 2060 ptc. t +61 2 8920 0800

Document Set ID: 6719671

Version: 1, Version Date: 07/09/2020

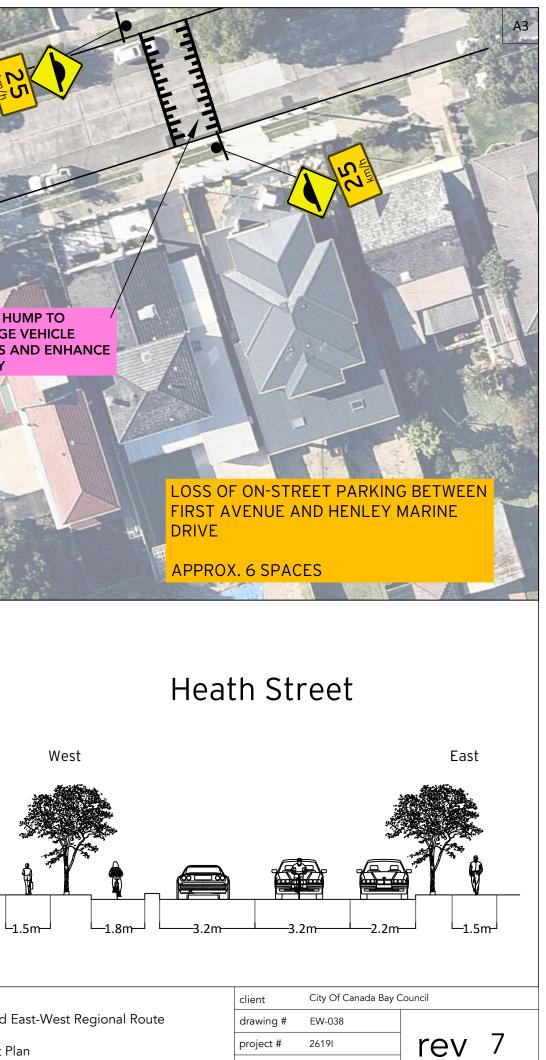
First Avenue

11

L-1.5m-└__1.8m_ drawing title

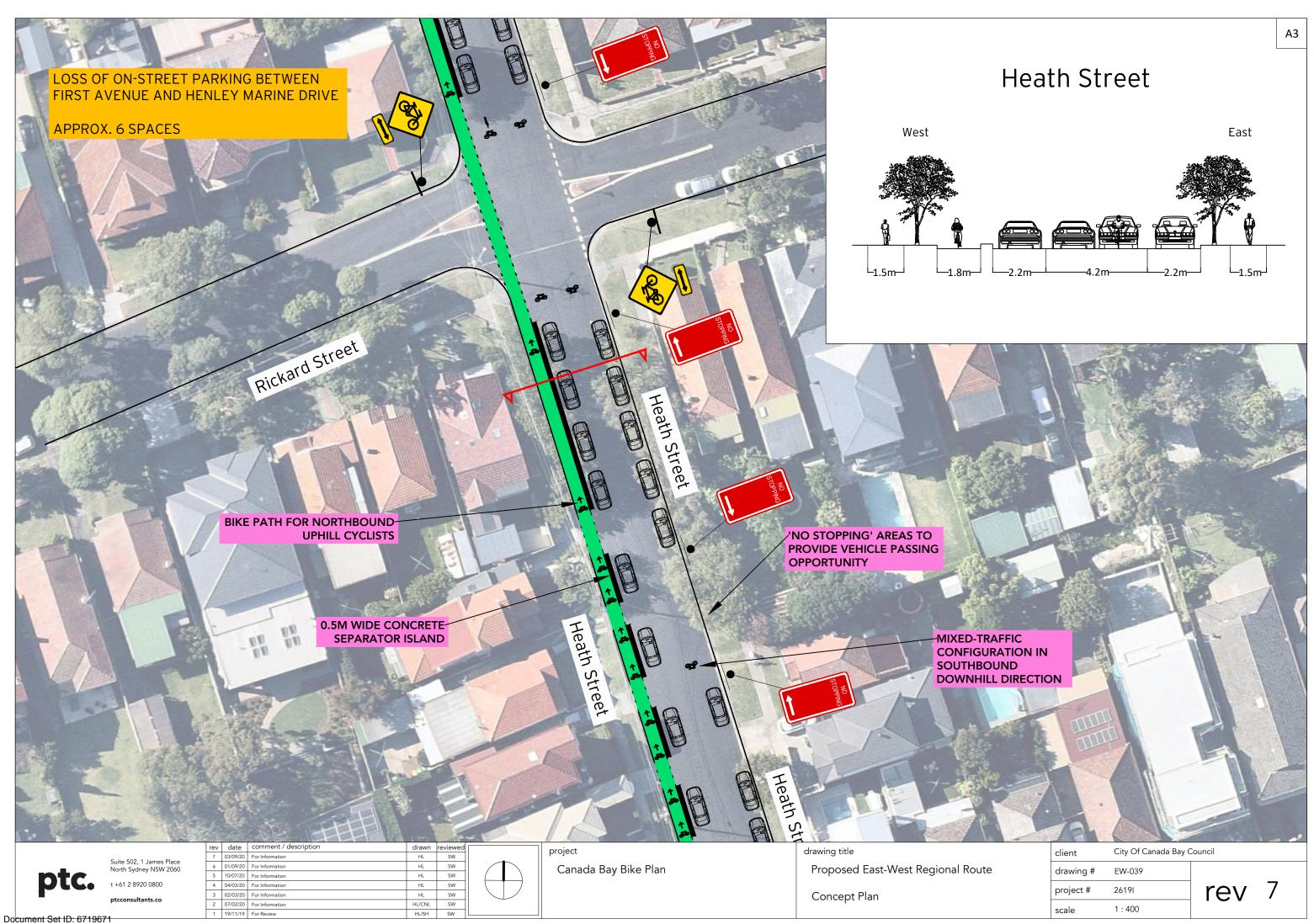
Proposed East-West Regional Route

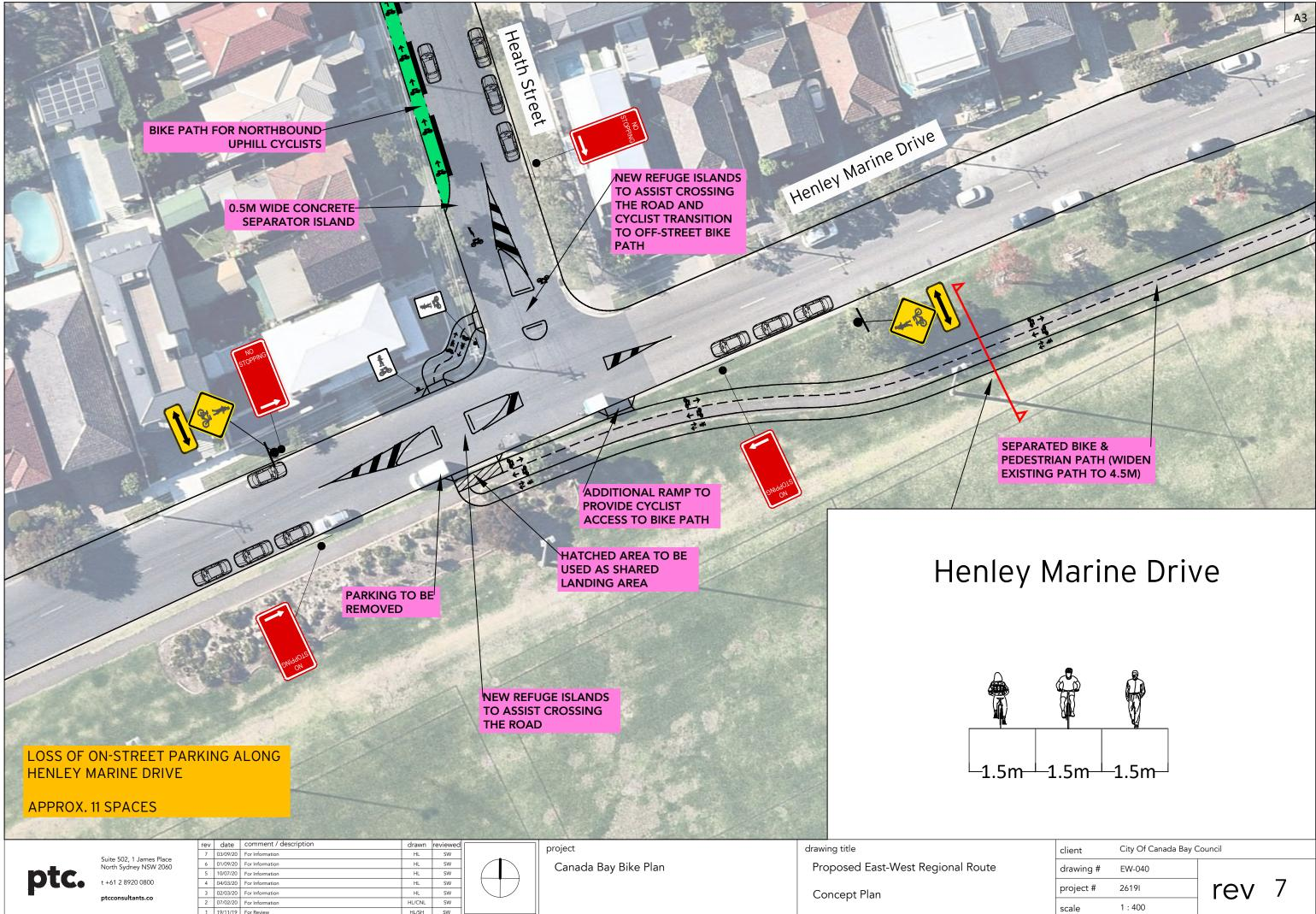
Concept Plan



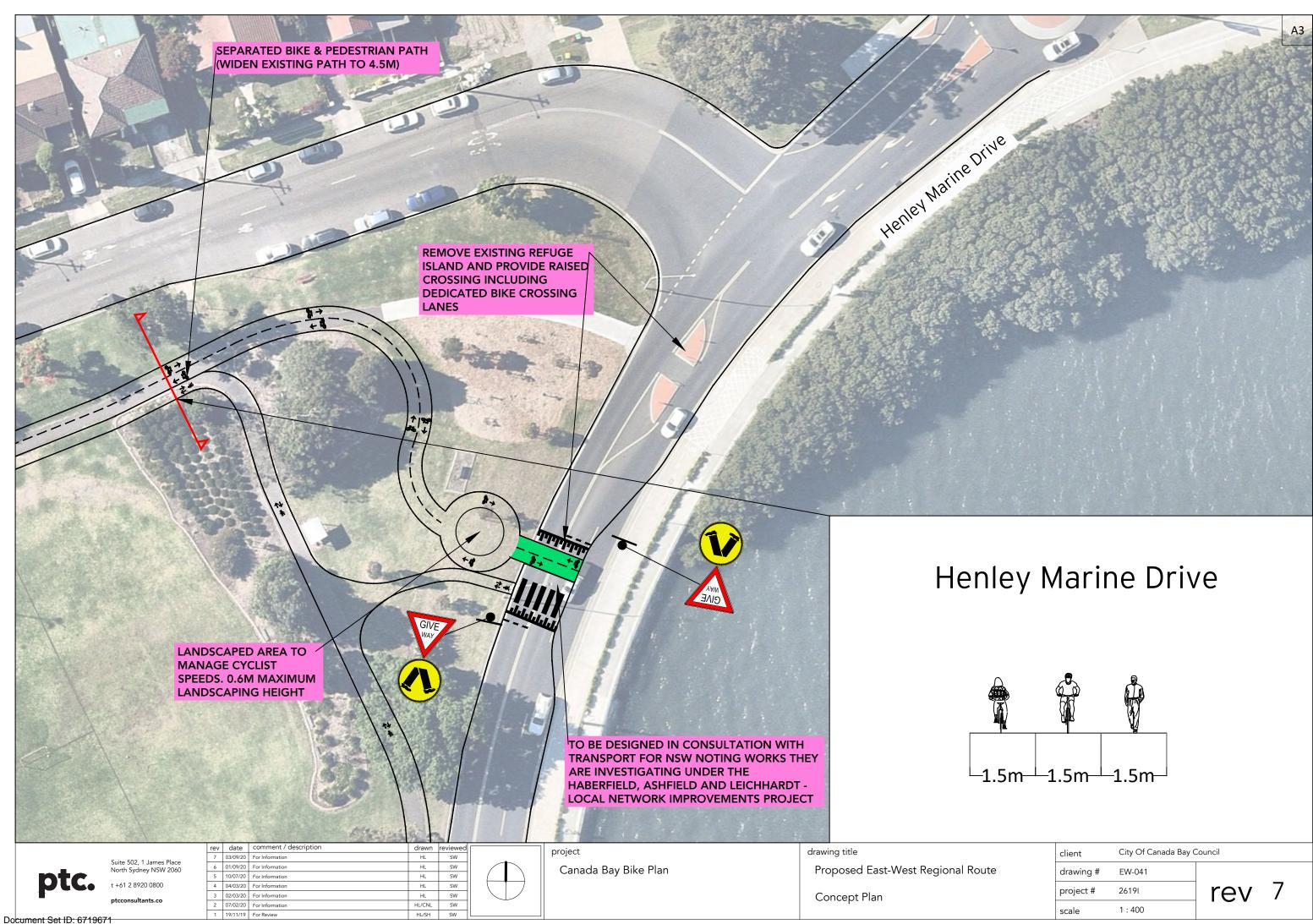
scale

1:400





	client	City Of Canada Bay Council		
c	drawing #	EW-040		
	project #	26191	rev	7
	scale	1 : 400		



client	City Of Canada Bay Council		
drawing #	EW-041		
project #	26191	rev	7
scale	1 : 400		